

Acquisition Directorate

Research, Development, Test & Evaluation

FY20 RDT&E Project Portfolio



UNCLAS | FY20 RDT&E Project Portfolio RDC | A. Arsenault | October 2020



Table of Contents – FY20 RDT&E Project Portfolio

Branch Area	Project #	Project	Slide #
	5705	Airborne Use of Force (AUF) (Completed)	4
	5601	U.S. Coast Guard Rotary Wing Covert Study (Completed)	5
Aviation	7619 (2020-10)	Autonomous Surface-Search Sensor for Manned Aircraft	6
Aviation	7937	Incorporating Sensor Performance in SAROPS (Branch Change) (Title Change)	7
	7821 (2020-21)	Airborne Counter Unmanned Aircraft Systems (C-UAS)	8
	7691	Beyond Visual Line of Sight (BVLOS) Technology for Coast Guard (CG) Unmanned Aircraft System (UAS) Operations (Early Start: 2020-12)	9
	1108	Cell Phone Location for Search and Rescue (Continuation from FY19) (Completed)	10
C51	1103	Enhanced Person in the Water (PIW) Detection (Completed)	8 20-12) 9 10 11 12 13 13 14 15 16 17 18 19 19
(Command, Control,	2218	Countering GPS Interference (Completed) - Legislative Requirement	
Communications, Computers,	8116	Intelligence, Surveillance and Reconnaissance (ISR) Enterprise Data Network Study and Analysis (Completed) - U.S. Department of Homeland Security Science and Technology Directorate funding	13
Cyber, and	8120 (2020-5)	Redefine Field Intelligence Reporting and Analysis	14
Intelligence)	8502	Cybersecurity Vulnerabilities, Threats, and Risk Mitigation Strategies for Coast Guard Surface and Air Assets	15
	7812	Maritime Counter Unmanned Aircraft Systems (C-UAS)	16
	11011	Performance of Daytime Distress Signals (Continuation from FY19) (Completed)	17
	2702	Develop an Environmentally Friendly Buoy Mooring System (Completed)	18
	4212	Vessel of Opportunity Skimming System (VOSS) Technology Market Research (Completed) - Oil Spill Liability Trust Fund funding	19
	4705	Oil Sands Products Spill Response (Completed) - Oil Spill Liability Trust Fund & Great Lakes Restoration Initiative funding	20
E&W (Environment &	4711 (2020-17)	Advancing UAS and AUV Capabilities to Characterize Water Column and Surface Oil in Ice Environments - Oil Spill Liability Trust Fund funding	4 5 6 7 8 9 10 11 12 13 14 15 16 17 18 19
Waterways)	1008	Survival Modeling, Reporting, and Statistics	22
	47041	In-Situ Oil Burn (ISB) Research - Oil Spill Liability Trust Fund & Great Lakes Restoration Initiative funding	23
	1205 (2019-15)	Mass Rescue Life Saving Appliance (MRLSA)	$ \begin{array}{c cccc} & 4 \\ & 5 \\ & 6 \\ & 7 \\ & 8 \\ & 12 \\ & 9 \\ & 10 \\ & 11 \\ & 12 \\ & 13 \\ & 14 \\ & 15 \\ & 16 \\ & 17 \\ & 18 \\ & 19 \\ & 20 \\ & 21 \\ & 22 \\ & 21 \\ & 22 \\ & 23 \\ & 24 \\ & 25 \\ & 26 \\ & \\ \end{array} $
	4710	Nearshore and Inland Evaluation of the Estimated Recovery System Potential (ERSP) Calculator - Oil Spill Liability Trust Fund funding	25
	2703 (2020-13)	Next Generation Aids to Navigation Buoys & Alternative Moorings (Title Change)	26
	4135 (2020-23)	Ballast Water Management (BWM) Research and Development - Great Lakes Restoration Initiative funding	27



Table of Contents – FY20 RDT&E Project Portfolio

Branch Area	Project #	Project	Slide #
	7759	Evaluation of Potential CG Use of CubeSats (Completed)	28
	0500	- U.S. Department of Homeland Security Science and Technology Directorate funding	00
ITNET	6509	Iceberg Detection and Information Dissemination Methods (Branch Change) (Completed)	29
ITNET	58041	CG Nearshore Use of FirstNet	30
(IT & Networks)	8702 (2020-11)	Evaluate Network Accelerator Technology to Improve Cutter Information Technology (IT) Performance	31
	8701 (2019-16)	Automatic Identification System (AIS) Cyber Security	32
	8503 (2020-24)	Radio Frequency (RF) Communications in a Cloud Environment (NEW)	33
	8107	Extended Reality (XR) Capabilities for Coast Guard Mission Support (Title Change)	34
	8703 (2020-4)	Evaluation and Testing of VHF Data Exchange System (VDES) Impacts on the Automatic Identification System (AIS)	35
	3502	Risk Based Cruise Ship Safety Score (Completed)	36
MSA	6512	Ice Condition (ICECON) Risk Assessment Tool(s) (Completed)	37
	3309	Exploring Machine Learning (ML) for Application in USCG Mission Planning & Disaster Response (Completed)	38
(Modeling,	7529	Research into Navigational Safety Risk Modeling and Analysis Tool	39
Simulation, & Analysis)	7401 (2019-19)	Machine Learning Platforms to Improve Coast Guard Tools	40
Allalysisj	9204	Condition-Based Maintenance (CBM) for Coast Guard Asset Product Lines	41
	7820 (2019-35)	Maritime Unmanned System Technology (MUST) (Branch Change)	42
	5921	Define and Communicate Exclusion Zones (Continuation from FY19) (Completed)	43
	7758	Evaluation of Three-Dimensional (3D) Printing Technology for Coast Guard Applications (Continuation from FY19) (Completed)	44
	5301	Safety Parameters for ICE Operations (SPICE Ops) (Completed)	45
	7760	Corrosion Control and Monitoring (Completed)	46
	62102	Arctic Technology Evaluation 2019-2020	47
Surface	7210	Low-Cost MDA Pilot	48
	7210	- Legislative Requirement	
	5507	Bromine-Free Water Purification Systems - Legislative Requirement	49
	5922	Counter Unmanned Underwater Vehicle (C-UUV)/Anti-Swimmer Technology	50
			50
	5807 (2018-16)	Drug and Explosives Detection Technologies	16



Table of Contents – FY20 RDT&E Project Portfolio

Branch Area	Project #	Project	Slide #
STIC	7702	Operational Test Agent (OTA) for the sUAS for NSC Program (Completed) - Procurement, Construction, and Improvement	52
(Science &	4110	Diesel Outboard Development (Branch Change) (Completed)	53
Technology Innovation Center)	6812	Support of Alternatives Analysis for the Waterways Commerce Cutter (Completed) - Procurement, Construction, and Improvement	54
minovation center	99953	FY20 Science & Technology Innovation Center Tasks	55
Miscellaneous	N/A	FY20 Short Term Analytical Support Efforts	56



Airborne Use of Force (AUF)

Mission Need: Determine appropriate weapon and ammunition combination to disable non-compliant vessel engines and minimize collateral damage during AUF engagements.

Project Objectives:

• Use computational modeling, limited static and dynamic testing to parameterize secondary effects of various round types when used against representative-sized outboard motors (~75 horsepower and ~200 horsepower) while employing current U.S. Coast Guard (CG) AUF/counter drug techniques, tactics, and procedures.

Key Milestone / Deliverable Schedule:

	Project Start	1 Oct 1	18 🗸	
	Kick-off/Test Design Meeting	28 Nov 1	8 🗸	
	Conduct Model Evaluation and Live Fire Test			
	VIP Demonstration	11 Sep 1	19 🗸	•
-	Airborne Use of Force (Report)	28 Feb 2	20 🗸	•
	Project End.	28 Feb 2	20 🗸	-



Sponsor:CG-711Stakeholder(s):CG-721, ATC Mobile, CG AUF Units,
U.S. Army Engineer Research & Development Center

Project #:Anticipated Transition:Knowledge Product5705Influence Tactics, Techniques, & Procedures

Notes:

- Leverage prior CG Research and Development Center work.
- Collaborate with Federally Funded Research & Development Center or other U.S. Department of Defense partner for live fire range testing.

RDC Research Lead: Mr. Jay Carey CG-926 Domain Lead: Mr. Scott Craig

For more information, call (860) 271-2600 or e-mail RDC-Info@uscg.mil

★ Indicates RDC product.

 \star




U.S. Coast Guard Rotary Wing Covert Study

Mission Need: Improve covert Tactics, Techniques, and Procedures (TTP) for rotary wing aircraft.

Project Objectives:

- Provide the U.S. Coast Guard (CG) rotary wing aviation community with data that documents the recommended TTPs for conducting covert surveillance.
- Determine lateral and vertical distances for the H-65 and H-60 to remain covert from potential targets in the maritime environment.
- Assist Command, Control, Communications, Computer, Intelligence, Surveillance, and Reconnaissance community with better understanding for future remote sensor acquisitions that allow for well-defined covert standoff distances.

Key Milestone / Deliverable Schedule:
Project Start1 Oct 18 <
Define/Limit Target Vessel Parameters
Data Collection
Aircraft Characteristics Modeling and Simulation
Execute Operational Field Test
U.S. Coast Guard Rotary Wing Covert Study (Report & Brief)26 Jun 20 ✓
Project End



★ Indicates RDC product.

*



Autonomous Surface-Search Sensor for Manned Aircraft

Mission Need: Greater efficiency and effectiveness of searches conducted by airborne assets.

Project Objectives:

- Update market research on autonomous sensor systems for maritime search.
- Determine the potential for autonomous surface-search sensor integration on U.S. Coast Guard (CG) rotary wing assets.
- Expand the CG's existing autonomous sensor performance data set.
- Model the impact of executing search missions with an autonomous sensor package.

Key Milestone / Deliverable Schedule:

Project Start	1 Oct 19 ✓
Autonomous Sensor Technology Update	18 May 20 🗸
Autonomous Surface-search Sensor Performance Data Update	16 Jun 20 🗸
Integration Hardware/Software Engineering	19 Aug 20 🗸
Mission Performance Modeling	19 Aug 20 🗸
Autonomous Surface Search Sensor for CG Rotary Wing Assets (Report)	Jan 21
Project Completion	Jan 21



Sponsor: CG-711 Stakeholder(s): CG-41, CG-SAR, CG-931 Project #: Anticipated Transition: Knowledge

Project #:Anticipated Transition:Knowledge Product7619Future Technology

Notes:

• This project builds on autonomous sensor research for unmanned aircraft executed under CG Research and Development Center Project 7810: Advanced Small Unmanned Aircraft System Sensor Investigations.

RDC Research Lead: Mr. Evan Gross CG-926 Domain Lead: Mr. Scott Craig

For more information, call (860) 271-2600 or e-mail RDC-Info@uscg.mil

Indicates RDC product.



Acquisition Directorate Research & Development Center

Incorporating Sensor Performance in SAROPS

Mission Need: Time and cost effective methodology to incorporate sensor capabilities in the Search and Rescue Optimal Planning System (SAROPS).

Project Objectives:

- Research and document the SAROPS data requirements related to sensor inputs.
- Determine sensitivity of SAROPS search metrics to inputs.
- Identify a resource-effective approach to develop the sensor-specific data required for use in SAROPS.
- Create a prototype of this new approach for developing the sensor-specific data.

	Key Milestone / Deliverable Schedule:
	Project Start 2 Oct 17 ✓
	Completion of Work Under Original Project Scope 13 Mar 19 ✓
	Project Re-scoped and Retitled 11 Jul 19 ✓
★	Required SAROPS Input to Develop Sweep Width (Brief)15 Dec 19 ✓
	Key Decision Point16 Dec 19 ✓
	Conduct Sensitivity Analysis & Investigate Underlying Assumptions Dec 20
\star	SAROPS Sensitivity Analysis (Brief) Jan 21
	Research Novel Methods to Develop Sensor-Specific DataMay 21
*	Incorporating Sensor Performance in SAROPS (Brief) Jun 21
*	Prototype Tool for Incorporating Sensor Performance in SAROPS
	(Prototype) Dec 21
*	Incorporating Sensor Performance in SAROPS (Report) Feb 22
	Project End Feb 22
*	Research Novel Methods to Develop Sensor-Specific DataMay 21 Incorporating Sensor Performance in SAROPS (Brief)Jun 21 Prototype Tool for Incorporating Sensor Performance in SAROPS (Prototype)



Sponsor: Stakehol	dor(c). LANT, PAC, F	ORCECOM, D1, D7, D9, D11,
Project #: 7937	Anticipated Transition: Knowledge Product Influence Tactics, Techniques, & Procedures	
 Notes: Leverages U.S. Coast Guard Research and Development Center's previous work with developing SAROPS sensor inputs. 		
U		1

e-mail RDC-Info@uscg.mil

★ Indicates RDC product.



Acquisition Directorate Research & Development Center

Airborne Counter Unmanned Aircraft Systems (C-UAS)

Mission Need: Technology and tactics to secure airspace from small Unmanned Aircraft Systems (sUAS).

Project Objectives:

- Characterize the aviation mission for countering sUAS threats.
- Benchmark ground-based C-UAS solutions and determine the potential for transition to airborne platforms.
- Investigate robust airborne detection, tracking, classification, and identification technologies for airborne assets.
 - Generate a prototype Technical Data Package (TDP) for an airborne C-UAS system.
 - Fabricate and integrate a minimally invasive C-UAS demonstration prototype.
- Conduct prototype test and evaluation to assess functional characteristics.

Key Milestone / Deliverable Schedule:

Please e-mail <u>RDC-Info@uscg.mil</u> for information concerning the Milestones and Deliverable Schedule.



Sponsor: CG-711 **Stakeholder(s):** CG-41, CG-711, CG-26, CG-68, CG-5R, ALC

Project #:
7821Anticipated Transition:
Future TechnologyKnowledge Product

Notes:

• This effort will leverage partnerships with the U.S. Department of Homeland Security Science and Technology Directorate, Air Force Research Laboratory, Naval Air Systems Command, and other government organizations.

RDC Research Lead: C-UAS Research Team CG-926 Domain Lead: C-UAS Research Team

For more information, call (860) 271-2600 or e-mail RDC-Info@uscg.mil





Beyond Visual Line of Sight (BVLOS) Technology for Coast Guard (CG) Unmanned Aircraft System (UAS) Operations

Mission Need: BVLOS operations for CG UAS.

Project Objectives:

- Leverage U.S. Southern Command (SOUTHCOM) efforts to explore Vertical Takeoff and Landing (VTOL) operations from a CG Cutter (CGC).
- Establish evaluation team for Detect and Avoid (DAA) technologies.
- Submit a Request for Information (RFI) for DAA technologies to assist BVLOS operations.
- Integrate DAA technologies for conducting BVLOS operations [sUAS 1st].
- Conduct land and vessel based evaluations using DAA technology [sUAS 1st].
- Incorporate DAA technology into VTOL platform.
- Conduct a VTOL BVLOS Limited User Evaluation from a CGC.
- Inform due regard parameters for CG BVLOS UAS operations.
- Establish a BVLOS Certificate of Authorization for Coast Guard operations.

Key Milestone / Deliverable Schedule:

	Project Start	9 ✓
	Establish Evaluation Team for DAA Technologies	.9 ✓
	Submit RFI for BVLOS Technologies 15 Jan 2	20 🗸
	Coordinate VTOL Demonstrations from a CGC 10 Aug 2	20 🗸
\star	VTOL Operations from a CGC (Brief)Nov 2	20
	Integrate BVLOS Technologies into sUAS Apr 2	21
	Conduct Land Based BVLOS Tech Demonstration with sUAS Jul 2	21
	Conduct Vessel Based BVLOS Tech Demonstration with sUASJan 2	22
\star	Land and Vessel Based BVLOS Demonstrations (Brief) Mar 2	22
	Integrate BVLOS Tech with VTOL Platform Aug 2	22
	Conduct BVLOS Limited User Evaluation with VTOLNov 2	22
\star	Beyond Visual Line of Sight UAS Operations (Report)Mar 2	23
	Project End Mar 2	23



Sponsor:CG-711Stakeholder(s):CG-751, CG-931, SOUTHCOM, JIATFS

Project #:
7691Anticipated Transition:
Knowledge Product
Acquisition Milestone Support

Notes:

- Establish Memoranda of Understanding and Cooperative Research and Development Agreements as necessary with industry partners.
- Leverage efforts of SOUTHCOM, Federal Aviation Administration, National Oceanic and Atmospheric Administration (NOAA), Joint Interagency Task Force South (JIATFS), and other government agencies.

RDC Research Lead:	CG-926 Domain Lead:
Mr. Stephen Dunn	Mr. Scott Craig

For more information, call (860) 271-2600 or e-mail RDC-Info@uscg.mil



Cell Phone Location for Search and Rescue

Mission Need: Cell phone technology to support the precise geo-location of distressed mariners in mayday and Search and Rescue (SAR) scenarios.

Project Objectives:

- Conduct market research, identify, and assess state of the market Commercial/Government off the Shelf (COTS/GOTS) geo-locating system(s).
- Evaluate COTS/GOTS solutions on land and at sea to identify possible enterprise solutions.
- Inform functional requirements and Tactics, Techniques and Procedures (TTP) for cell phone geo-location methods.
- Without distracting from the necessity of carrying VHF-FM equipment, contribute to an awareness campaign educating mariners to provide cell phone numbers in float plans, place cell phones in waterproof sleeves, and carry onboard solar cell phone chargers to extend mobile battery life.

Key Milestone / Deliverable Schedule:

Project Start	3 Oct 16 √
Document Functional Requirements	30 Dec 16 🗸
Obtain OTA Agreement with DHS S&T	24 Aug 17 ✓
Market Research	8 Jan 18 🗸
Cell Phone Location for SAR-Market Research (Brief)	17 Jan 18 ✓
Obtain COTS/GOTS Solutions for Demonstrations	14 Sep 18 ✓
Conduct Demonstrations (Lab, Land, and Sea):	
Commercial Solution Pilot Begin SECLI	10 Jun 19 ✓
Cell Phone Location for SAR (Report)	25 Nov 19 ✓
Project End	25 Nov 19 ✓



Sponsor: CG-SAR Stakeholder(s): CG-761, CG-BSX, CG-MLE, LANT/PAC-6, C3CEN, C4IT SC, FORCECOM, CBP, DHS S&T

Project #:Anticipated Transition:Product1108Fielded Prototype

Notes:

- Use of Cooperative Research and Development Agreement (CRADA)/S&T Other Transaction Authority (OTA)/S&T Small Business Innovation Research (SBIR).
- Rapid deployment COTS solutions will be investigated in parallel to DHS S&T/CRADA efforts.

RDC Research Lead: Mr. Sekaran Jambukesan CG-926 Domain Lead: Ms. Holly Wendelin

For more information, call (860) 271-2600 or e-mail RDC-Info@uscg.mil

★ Indicates RDC product.



 \star

Acquisition Directorate Research & Development Center

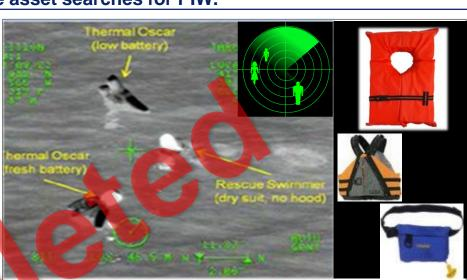
Enhanced Person in the Water (PIW) Detection

Mission Need: Maximize the effectiveness of air and surface asset searches for PIW.

Project Objectives:

- Solicit general public through prize competition for modifications/ enhancements to floatation devices that increase conspicuity and improve detection probability. Potential benefits include:
 - Increase conspicuity of PIW and small targets in an open water environment using existing U.S. Coast Guard assets.
 - Decrease the time required to search a given open water area in various sea-state and weather conditions.
 - Reduce the burden on air and surface asset sensor operators.
- Perform limited user field evaluations of selected technology.

	Project Start	2 Oct 17 ✓
	Prize Challenge Posting Completed	5 Sep 18 🗸
★	Enhanced Person in the Water: Ready For Rescue Prize	
	Challenge Competition (Report)	20 Dec 18 ✓
	RDC Piranha Pool Completed.	29 Mar 19 🗸
	Limited User Evaluation Completed	24 Sep 19 ✓
★	Enhanced Person in the Water Detection (Report)	24 Feb 20 ✓
	Project End	24 Feb 20 🗸



 Sponsor:
 CG-ENG-4

 Stakeholder(s):
 CG-731, CG-411, CG-SAR, CG-761, ATC, CG-BSX, CG-INV, CG-CVC

 Project #:
 Anticipated Transition:

 1103
 Fielded Prototype

 Notes:
 • Project includes use of the U.S. Department of Homeland Security Science and Technology Directorate Prize Competition process.

 RDC Research Lead:
 Ms. Judi Connelly

 Ms. Judi Connelly
 Ms. Holly Wendelin

For more information, call (860) 271-2600 or e-mail RDC-Info@uscg.mil

★ Indicates RDC product.



UNCLAS/USCG Research & Development Center Internet Release is Authorized

Countering GPS Interference

Mission Need: Develop a means to detect, localize, alert, and mitigate sources of Global Positioning System (GPS) interference in the maritime domain.

Project Objectives:

- Develop wide area GPS interference detection based on existing networks of GPS receivers such as Nationwide Automatic Identification System.
- Investigate GPS interference mitigation technologies to counter effects aboard U.S. Coast Guard (CG) vessels. Investigate tactical GPS interference detection capability for CG units to operate to find GPS interference sources.
- Develop notification methods for maritime users via marine safety information methods such as broadcast notice to mariners, Automatic Identification System application specific messages, and navigation data.
- Bring maritime experience to the U.S. Department of Homeland Security (DHS) Science and Technology Directorate (S&T) First Responders & Detection Division (FRD) Position, Navigation and Timing (PNT) efforts.

	Key Milestone / Deliverable Schedule:	
	Project Start	18
	DHS S&T 2018 GPS Equipment Tests 21 Sep	
	Test CG GPS Units at Live Sky Test Event	19
	Demonstration of Wide Area GPS Interference Detection	19
★	Countering GPS Interference (Brief)	19
★	Countering GPS Interference (Report & Brief) 1 Jun 2	20
	Project End. 1 Jun 2	20



Sponsor:CG-NAVStakeholder(s):CG-68, CG-761, CG-791, C4IT SC, C3CEN,NAVCEN, DHS S&T (FRD)						
Project #: 2218Anticipated Transition: Influence Tactics, Techniques, & Procedures						
 Notes: Legislative requirement. Partner with U.S. Army Communications-Electronics Research, Development and Engineering Center and Air Force Research Laboratory. Continue working with DHS S&T (FRD) PNT Program. Leverage GPS/AIS results from RDC Project 8502: Cybersecurity Vulnerabilities, Threats, and Risk Mitigation Strategies for Coast Guard Surface and Air Assets. 						
-	C Research Lead:	CG-926 Domain Lead:				
Mr. Jay Spalding Ms. Holly Wendelin						

For more information, call (860) 271-2600 or e-mail RDC-Info@uscg.mil

★ Indicates RDC product.



Intelligence, Surveillance and Reconnaissance (ISR) Enterprise **Data Network Study and Analysis**

Mission Need: Enable intelligence-driven operations and collaboration for continued decision advantage in support of all U.S. Coast Guard (CG) missions.

Project Objectives:

- Establish the necessary cross-component Joint Requirements Council (JRC) chartered team to support the development and deployment of a U.S. Department of Homeland Security (DHS) enterprise ISR data network solution.
- Support all need validation analyses and mission need objectives to successfully obtain Acquisition Decision Event (ADE) 0 and 1 approvals.
- Perform technology demonstrations (shore, surface, air) as needed to inform mission need documentation deliverables.
- Specifically focus on cyber security related requirements as solution alternatives are analyzed.
- Support development of requisite CG resource proposals.
- Ensure the smooth transition into the Analyze/Select phase of the Acquisition Lifecycle Framework.

Kev Milestone / Deliverable Schedule:

	Project Start 14 Jun 17 🗸
	Standup ISR Enterprise Data Network Integrated Product Team 24 Nov 17 ✓
*	Capability Analysis Study Plan Tactical DHS ISR Data Network 20 Dec 17 ✓
	Start Technology Demonstration(s) to Inform Mission Need6 Jun 19 ✓
	ISR Enterprise Data Network Concept of Operations (CONOP) Draft delivered to sponsor
*	ISR Enterprise Data Network Capability Analysis Report (CAR)23 Mar 20 ✓
*	ISR Enterprise Data Network Mission Needs Statement (MNS) 12 May 20 ✓
★	DHS Tactical ISR Network: Project Summary (Report)14 Jul 20 🗸
	Project End 14 Jul 20 ✓



CG-26, DHS S&T (BIM) **Sponsor:** CG-93, CG-711/731/741/751/761/791/771, CG-671/68, Stakeholder(s): MIFC, ICC, C4IT SC, CYBERCOM, AREA-6

Project #: Anticipated Transition: Knowledge Product 8116

Acquisition Milestone Support

Notes:

- Partner with DHS Science and Technology Directorate (S&T).
- Align with DHS, U.S. Department of Defense, and intelligence community information technology enterprise solutions, including the integrated maritime domain environment.
- Dates for Joint Requirements Integration and Management System documents are contractor deliverable dates and are independent of the JRC timeline for approval.

RDC Research Lead: LT Anne Newton

CG-926 Domain Lead: Ms. Holly Wendelin

For more information, call (860) 271-2600 or e-mail RDC-Info@uscg.mil

Indicates RDC product.



Redefine Field Intelligence Reporting and Analysis

Mission Need: Improved information dominance in the maritime domain.

Project Objectives:

- Research cutting edge human language tools, artificial intelligence, machine learning and other analytical tools that can help to automate analysis of field intelligence reports.
- Comprehensively assess intelligence reporting and analyze evaluation processes/constraints within tactical units and intelligence production centers.
- Research government cloud technology that will holistically enable the conditions for shorter feedback loops with relevant, timely, and predictive intelligence for CG decision makers.

Key Milestone / Deliverable Schedule:

Project Start 1 Oct 19 ✓
Field Collector Summit
Intelligence Collection Unit Visits 5 Mar 20 ✓
Research Functional Characteristics and Processes
Complete Prototype
Limited User Evaluation of Prototype 30 Sep 20 ✓
Redefine Field Intelligence Reporting and Analysis (Report & Brief)Feb 21
Project End Feb 21



Sponsor: Stakeholo	CG-25 CG-68, CG-5R, ler(s):CG-CI, CG-CGI	CG-CYBER, CG-761 S, ICC, MIFCPAC, MIFCLANT		
Project #: 8120Anticipated Transition: Pending AcquisitionProduct				
 Notes: Partner with the Federal Bureau of Investigation, the U.S. Department of Defense, U.S. Department of Homeland Security Office of Intelligence and Analysis, Office of the Director of National Intelligence, U.S. Immigrations and Customs Enforcement Homeland Security Investigations, as well as other external agencies that we learn about, to study the tools/process they currently use. 				
RDC	C Research Lead:	CG-926 Domain Lead:		

For more information, call (860) 271-2600 or e-mail RDC-Info@uscg.mil

LT Anne Newton

★ Indicates RDC product.



14

Ms. Holly Wendelin

Cybersecurity Vulnerabilities, Threats, and Risk Mitigation Strategies for Coast Guard Surface and Air Assets

Mission Need: U.S. Coast Guard (CG) platforms require resistance and resilience to cyber attacks.

Project Objectives:

- Conduct cyber security risk research analysis for Global Positioning System (GPS), Automatic Identification System (AIS) and specific mission oriented systems dependent on position, navigation and timing.
- Partner with the U.S. Department of Homeland Security Science and Technology Directorate to test specific equipment vulnerabilities and derive the impact and consequence of attacks to identify defense strategies.
- Perform a cyber assessment on a CG asset to identify vulnerabilities, threats and risk mitigation strategies.
- Develop and test a cyber risk mitigation strategy that could be used to recover compromised operational technology systems on CG surface and air assets.

Key Milestone / Deliverable Schedule:

	Project Start
	Inventory and Acquire GPS/AIS Units
	Conduct GPS/AIS Testing
	Inventory Surface Systems for Evaluation
	GPS/AIS Cyber Assessment (Report)22 Feb 18 ✓
	Conduct Surface Asset Assessment
	Research Cyber Risk Mitigation Systems at Other Labs
	Select CG Surface Asset for Cyber Risk Mitigation18 Dec 19 ✓
	Develop Cyber Risk Mitigation Strategy in Lab Environment29 Jun 20 ✓
	Conduct Cyber Risk Mitigation Demonstration on CG Cutter2 Sep 20 ✓
	Cybersecurity for Coast Guard Surface and Air Assets
	(Report & Brief) Feb 21
	Project End Feb 21



Sponsor: Stakeholo	CG-791 CG-761, CG-7 CYBERCOM	11, CG-751, CG-933, C4ITSC,		
Project #: 8502Anticipated Transition: Influence Tactics, Techniques, & Procedures				
 Notes: Leverage research and development efforts of the Office of Naval Research's Resilient Hull, Infrastructure, Mechanical, and Electrical Security program; Federally Funded Research and Development Centers; and University Affiliated Research Centers. Partner with Johns Hopkins University Applied Physics Lab on U.S. Navy Sea Change initiatives and cyber risk mitigation. 				
-	C Research Lead: Ir. Rob Taylor	CG-926 Domain Lead: Ms. Holly Wendelin		

For more information, call (860) 271-2600 or e-mail RDC-Info@uscg.mil

★ Indicates RDC product.



Acquisition Directorate Research & Development Center

UNCLAS/USCG Research & Development Center Internet Release is Authorized

Maritime Counter Unmanned Aircraft Systems (C-UAS)

Mission Need: Detect, track, identify, and defeat illicit use of UAS in the maritime environment.

Project Objectives:

- Inform requirements for C-UAS for the U.S. Coast Guard (CG) Ports, Waterways, and Coastal Security (PWCS) and Defense Readiness missions.
- Establish functional characteristics by evaluating system prototypes in an operational maritime environment
- Integrate successful systems to build an end-to-end layered defensive system prototype, aimed at increasing performance and usability while reducing size, weight and power and manning requirements.
- Provide C-UAS system subject matter expertise in development of tactics, techniques, and procedures for CONUS and OCONUS applications.

Key Milestone / Deliverable Schedule:

Please e-mail <u>RDC-Info@uscg.mil</u> for information concerning the Milestones and Deliverable Schedule.



For more information, call (860) 271-2600 or e-mail RDC-Info@uscg.mil

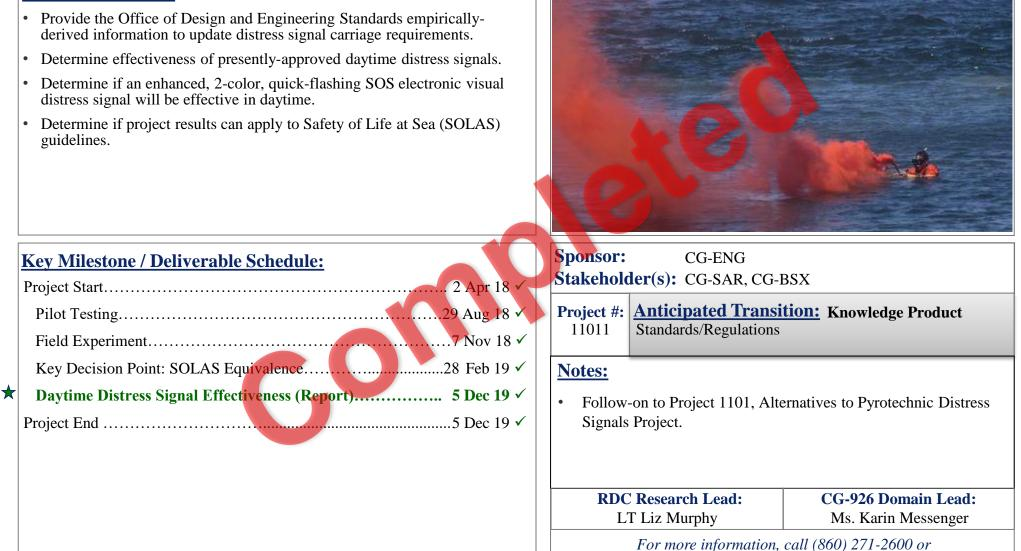




Performance of Daytime Distress Signals

Mission Need: Determine effectiveness of existing daytime distress signals.

Project Objectives:



★ Indicates RDC product.



UNCLAS/USCG Research & Development Center Internet Release is Authorized 17

e-mail RDC-Info@uscg.mil

Develop an Environmentally Friendly Buoy Mooring System

Mission Need: A buoy mooring system for environmentally sensitive areas that would avoid directly damaging nearby delicate plants and animals in the benthic zone.

Project Objectives:

- Conduct market research to determine alternatives to traditional buoy mooring systems.
- Develop and test prototypes to determine best buoy mooring technology for environmentally sensitive areas.

Key Milestone / Deliverable Schedule:

	Project Start	10 Nov	111
	Conduct Market Research	25 Feb	15
	Key Decision Point: Broad Agency Announcement or		
	Prize Competition	. 14 Oct	15 ✓
	Key Decision Point: Prototype Development	2 Jun	16 🗸
	Demonstration Start	3 Apr	18 🗸
5	Environmentally Friendly Buoy Mooring System		
	Deployment (Report)	. 14 Aug	18 🗸
	Demonstration End	. 14 Jun	19 🗸
5	Environmentally Friendly Buoy Mooring System		
	Deployment (Report)	. 14 Nov	19 🗸
	Environmentally Friendly Buoy Mooring System (Report)	3 Mar	20 🗸
	Project End	3 Mar	20 🗸



Sponsor:CG-NAVStakeholder(s):SILC-WOPL, D7, LANT

Project #:Anticipated Transition:Product2702Fielded Prototype

Notes:

- Supports Coral Reef Protection Executive Order 13089.
- Supports the Coast Guard Energy Renaissance Action Plan.

RDC Research Lead: Ms. Irene Gonin

CG-926 Domain Lead: Ms. Karin Messenger

For more information, call (860) 271-2600 or e-mail RDC-Info@uscg.mil

★ Indicates RDC product.



Vessel of Opportunity Skimming System (VOSS) Technology **Market Research**

Mission Need: State-of-the-market, logistically supportable VOSS technology.

Project Objectives:

- Research state-of-the-market technologies that can potentially replace the current VOSS equipment.
- Ensure VOSS technologies will be operable in D14/D17 Areas of Responsibility (AOR).
- Compile a report for possible future actions related to VOSS equipment replacement.

U. S. COAST GUARD

Key Milestone / Deliverable Schedule:	
Project Start	1 Oct 18 ✓
Capability Assessment/Mission Needs	18 Mar 19 🗸
Revise Tentative Baseline and Desired Functional Characteristics.	.18 Sep 19 ✓

Issue Request for Information (RF	I)		. 19 Nov 19) •
Receive RFI Responses				
Finalize Market Research		 	. 26 Feb 20) 🗸

Vessel of Opportunity Skimming System Technologies



Sponsor: CG-MER CG-751, CG-43, National Strike Force Coordination Center, PACAREA Stakeholder(s): **Anticipated Transition:** Knowledge Product **Project #:** Acquisition Milestone Support 4212

Notes:

• Oil Spill Liability Trust Fund funding.

RDC Research Lead: Mr. Alexander Balsley, P.E. **CG-926 Domain Lead:** Ms. Karin Messenger

For more information, call (860) 271-2600 or e-mail RDC-Info@uscg.mil

Indicates RDC product.

★



Oil Sands Products Spill Response

Mission Need: Research and develop enhanced decision-making tools and recovery/mitigation tools for responding to spilled oil sands products.

Project Objectives:

- Analyze and assess behavior, response issues and strategies in fresh and salt waters; and develop tactics and/or technologies that address gaps.
- Provide decision making/job aid tools for U.S. Coast Guard (CG) and commercial responders to aid in response planning and execution for spills of oil sand products in fresh and salt water.

	Key Milestone / Deliverable Schedule:
	Project Start 31 Aug 14
\star	Response to Oil Sands Products Assessment (Report) 29 Sep 15
\star	Underwater Sediment Sampling Research (Report) 19 Jan 17
*	Testing of Oil Sands Products Recovery in Fresh Water (White Paper) 2 Apr 18 v
	Bottom Mitigation Techniques Part 2 First Inland Test 26 Apr 18
	Bottom Mitigation Techniques Part 2 Offshore Test 31 May 18
	Bottom Mitigation Techniques Part 2 Second Inland Test 4 Apr 19
★	Mitigation of Oil Moving Along the Waterway Bottom (Report)14 Nov 19
	Consolidate Project Findings 16 Apr 20 v
\star	Oil Sands Products Spill Response (Report) 3 Aug 20 v
	Project End 3 Aug 20 v



 Sponsor:
 CG-MER

 Stakeholder(s):
 EPA, AREA-54, NOAA

 Project #:
 Anticipated Transition: Knowledge Product

4705 Anticipated Transition: Knowledge Production 4705 Knowledge Produ

Notes:

- Multiple funding sources including Oil Spill Liability Trust Fund and FY17-18 Great Lakes Restoration Initiative.
- Cooperative Research and Development Agreement with Enbridge Pipeline.
- Leverage research done by academia, U.S. Department of Energy Labs, and international academic institutions.

RDC Research Lead:	CG-926 Domain Lead:
Mr. Alexander Balsley, P.E.	Ms. Karin Messenger

For more information, call (860) 271-2600 or e-mail RDC-Info@uscg.mil

Indicates RDC product.



 \checkmark


 \checkmark

Advancing UAS and AUV Capabilities to Characterize Water Column and Surface Oil in Ice Environments

Mission Need: Technologies to detect and characterize oil spills in ice environments.

Project Objectives:

- Coordinate and conduct multi-agency lab and field tests to gain better understanding of aerial and underwater sensor capability in characterizing oil on the surface or in the water column in ice conditions.
- Determine remote vehicle telemetry capability to transfer sensor data to onscene responders or Incident Command as actionable information.



	Key Milestone / Deliverable Schedule:	
	Project Start	23 Jan 20 🗸
	Developed Interagency Reimbursable Work Agreement with National	
	Oceanic and Atmospheric Administration (NOAA)	3 Jun 20 ✓
	Phase 1: UAS/AUV Tests at Cold Regions Research and	
	Engineering Laboratory (CRREL) Completed	Nov 20
*	Laboratory Results and Way Ahead (Brief)	Jan 21
	Field Exercise Planning Completed	Feb 21
	Phase 2: UAS/AUV Systems Field Testing in Great Lakes or Arctic	
	Completed	Feb 21
	UAS/AUV Lab Experiments Results (Report)	Mar 21
	Data Schema for Data Stream Export Completed	May 21
*	UAS/AUV Systems Field Exercise Integration (Report)	Sep 21
	Project End	Sep 21

Sponsor:CG-MERStakeholder(s):CG-5RI, D1, D9, D17, ADAC, NOAA OR&R,
WHOI, MBARI, DHS S&T OUP

Project #:Anticipated Transition:Product4711Fielded Prototype

Notes:

- Oil Spill Liability Trust Fund funding.
- Partnerships with CRREL, Woods Hole Oceanographic Institute, Department of Homeland Security Science and Technology Office of University Programs, NOAA, Bureau of Safety and Environmental Enforcement, and U.S. Environmental Protection Agency.

RDC Research Lead:	CG-926 Domain Lead:
Mr. Alexander Balsley, P.E.	Ms. Karin Messenger

For more information, call (860) 271-2600 or e-mail RDC-Info@uscg.mil

★ Indicates RDC product.



Survival Modeling, Reporting, and Statistics

Mission Need: Improve SAROPS utility by incorporating better survival modeling and statistics.

Project Objectives:

- Improve Search and Rescue survival decision tools by incorporating methods that better account for survival time in warmer water (15°C (59°F)) and incorporate survival factors beyond heat production and heat loss.
- Develop a "dynamic" data base to validate model(s) against statistics, and permit model "fine-tuning" as the data base grows.
- Provide the Search and Rescue program an easily-integrated survival module that allows two-way compatibility with existing SAROPS processes.

Ø World (Countries) World (Countries) World (Low Res) World (Ideal Res) World (Ideal ground) Ø World (Ideal ground)			2 Name	Mate O Female Medium • 5' 9' ft' in' Medium • 184.1 b Medium • 24.9 b
	CG-SAF	Clothing ⊕ Land Ensembles ⊕ Aviation Ensembles ⊕ Maritime Ensembles ⊕ Wetsuit	hing Ensembles	Results Cold Functional Time (hr) Cold Survival Time (hr) Dehyd. Survival Time (hr) Calculate
Stakehold	ler(s): CG-5R, Anticipated 7 Influence Tactic	CG-761, C5IS [ransition:	Knowledge	
	es CG R&D Cent			with U.S. Applied Phys

Ms. Monica Cisternelli

CG-926 Domain Lead: Ms. Karin Messenger

For more information, call (860) 271-2600 or e-mail RDC-Info@uscg.mil

★ Indicates RDC product.



22

Key Milestone / Deliverable Schedule:

Project Start	1 Nov 17 ✓
Phase I: Survival Model Investigation and Statistics	
Investigated Requirements and Applications	30 Apr 18 ✓
Investigated State of Survival Models	6 Jul 19 ✓
Conducted Facilitated Workshop	28 Aug 19 ✓
Survival Statistics Brief	16 Dec 19 ✓
Key Decision Point to Progress to Model Implementation	
and Validation	
Enhanced CG Survival Model and Implementation –	
Phase I (Brief)	Nov 20
Phase II: Survival Model Implementation	
Adapt Model with Prioritized Survival Factors	Jun 21
Validate Survival Model	Jul 21
Enhanced CG Survival Model and Implementation	
Guidance (Report)	Sep 21
Project End	Sep 21

In-Situ Burn (ISB) Research

Mission Need: Improve ISB techniques, technology and monitoring to make ISB a more effective, practical and safe option for oil spill response.

Project Objectives:

- Determine best practices for operational use of ISB.
- Conduct literature review to investigate remote air-monitoring technologies.
- Develop and test procedures to support freshwater ISB of heavy oils with and without contaminated vegetation.
- Conduct air quality monitoring of smoke plumes during ISB field tests and compare with SMART protocol.
- Report results for reference by U.S. Coast Guard (CG) federal on-scene coordinators, regional response teams, agency partners, academia, national labs, and international stakeholders that addresses ability of technology to improve responder safety and increase sampling accuracy.

Key Milestone / Deliverable Schedule:

Project Start 1 Oct 18	~
	•
Mesoscale Freshwater Burns 19 Jul 19	✓
Large-scale Freshwater Burns	✓
Freshwater In-Situ Burn (Report) Oct 20	
Remote Air Monitoring Market Research Dec 20	
Develop Remote Air Monitoring Process Framework Feb 21	
Develop Test Plan for Remote Air Monitoring Mar 21	
Remote Air Monitoring During ISB (tentative) Apr 21	
Remote Air Monitoring During ISB (tentative) Jul 21	
Remote Air Monitoring Technology Evaluation (Report) Feb 22	
Project End Feb 22	



Sponsor:Great Lakes National Program Office, CG-MERStakeholder(s):CG-721, NSF, EPA, BSEE, LANT, PAC, D9, RRT5

Project #: Anticipated Transition: Knowledge Product

47041 Future Technology

Notes:

- Multiple funding sources including Oil Spill Liability Trust Fund and Great Lakes Restoration Initiative.
- Partner with academia and national labs to ensure result visibility and access.

RDC Research Lead: LT Liz Murphy CG-926 Domain Lead: Ms. Karin Messenger

For more information, call (860) 271-2600 or e-mail RDC-Info@uscg.mil

Indicates RDC product.



Acquisition Directorate Research & Development Center

Mass Rescue Lifesaving Appliance (MRLSA)

Mission Need: Lightweight, easy to use, temporary, mass rescue survivor platform.

Project Objectives:

- Find, promote, or develop the technology to manufacture an extremely compact, lightweight, rescue intervention device to safely keep 100+ persons out of the water for up to 24 hours.
- Transition the developmental result to the Office of Search and Rescue and capability stakeholders for implementation as a mass rescue tool.



	Key Milestone / Deliverable Schedule:
	Project Start1 Oct 19 ✓
	Request for Information (RFI)/Technology Assessment 1 Mar 20 ✓
*	MRLSA: Market Research Summary (Report)13 May 20 ✓
	DHS issues BAA Nov 20
	Interim Brief Apr 21
	Prototype Development (DHS S&T BAA) CompletedOct 21
	Prototype Evaluation CompletedNov 21
★	Mass Rescue Lifesaving Appliance (Report) Mar 22
	Project End Mar 22

 Sponsor:
 CG-SAR

 Stakeholder(s):
 CG-711, CG-731, CG-751, DHS S&T

 Project #:
 Anticipated Transition:

 1205
 Fielded Prototype

Notes:

- Partnership with Air Force Research Laboratory.
- Investigate National Aeronautics and Space Administration or other government agency partnership.
- DHS Science & Technology funded Broad Agency Announcement (BAA) for prototype development

RDC Research Lead: Ms. Monica Cisternelli CG-926 Domain Lead: Ms. Karin Messenger

For more information, call (860) 271-2600 or e-mail RDC-Info@uscg.mil

★ Indicates RDC product.



Acquisition Directorate Research & Development Center

Nearshore and Inland Evaluation of the Estimated Recovery System Potential (ERSP) Calculator Mission Need: An ERSP calculator to include response systems for the entire nearshore and inland operating

environment.

Project Objectives:

- Determine if an enhanced version of the existing offshore ERSP calculator provides improved efficiency for planning and response to oil spills.
- Use a prestigious national panel to conduct an independent review of the enhanced calculator to validate its functionality and usefulness.



	Key Milestone / Deliverable Schedule:
	Project Start1 Oct 16 ✓
	Feasibility Workshop Completed 21 Jun 17 ✓
\star	Feasibility of Extending the ERSP Calculator for Nearshore
	and Inland Waterways (Report)
	Completed Contract Negotiations for Calculator Design
	Started Development of Conceptual Model 1 Apr 19 ✓
\star	Inland ERSP Preliminary Factors, Requirements and
	Conceptual Model (Report)
\star	Inland ERSP Operational Environment Calculator
	(Design Document)30 Jun 20 ✓
	Started Development of Inland ERSP Calculator Software Tool Oct 20
	Began National Academy of Sciences (NAS) ReviewDec 20
\star	NAS Response Review of Inland ERSP (White Paper) Sep 21
	Began Revising Inland ERSP Calculator Based on NAS FeedbackApr 22
\star	Inland Evaluation of the ERSP Calculator (Prototype & User
	Guide)Jan 23
	Project EndJan 23

Sponsor:	CG-MER	
Stakeholo	ler(s): BSEE, AREA-:	54
Project #: 4710	Anticipated Transi Fielded Prototype	ition: Product
Notes:		
• Oil Spill	Liability Trust Fund fu	inding.
• Partners (BSEE).	1	ty and Environmental Enforcement
RDC	Research Lead:	CG-926 Domain Lead:
Mr. Ale	xander Balsley, P.E.	Ms. Karin Messenger
		11 (0(0) 071 0(00

For more information, call (860) 271-2600 or e-mail RDC-Info@uscg.mil

★ Indicates RDC product.



Next Generation Aids to Navigation Buoys & Alternative Moorings


Mission Need: Reduce U.S. Coast Guard (CG) Aids to Navigation (AtoN) buoy costs, increase buoy reliability and longevity, and moor buoys in an environmentally friendly way.

Project Objectives:

- Perform market study and document existing buoy types and specifications:
- Consider hard shell plastic, fiberglass and different-shape buoys.
- Develop a catalog for continued CG use.
- Develop standardized stretch hose mooring technology for all coastal buoy environments.
- Perform field test to determine optimal buoy replacement & mooring options:
 - Obtain the most promising buoys/moorings for exposed, semi-exposed, protected, river, and ice.
 - Deploy each type in proper environment, evaluate performance & document.
 - Provide functional characteristics for next generation buoys.

Key Milestone / Deliverable Schedule:

Project Start 1 Oct 19 v	1
Complete World Wide Market Study of Buoys 31 Mar 20 •	1
Gather Feedback from Sponsor and Stakeholders	1
Selection of Most Promising Buoys for Testing 31 Aug 20 •	1
Next Generation AtoN Buoys: Market Study Report (Report)17 Sep 20 🗸	1
Test Plan for Buoys and MooringsOct 20	
Perform Engineering Design and Fabrication of Alternative	
Moorings Jan 21	
Next Generation Buoy and Alternative Mooring Field	
Test Update (Brief) Sep 21	
Field Test for Buoys and Moorings Oct 22	
New Buoy Field Trial and Alternative Moorings	
Summary (Report)Jul 23	
Project End Jul 23	



 Stakeholder(s): CG-NAV, Districts

 Project #:
 Anticipated Transition:
 Knowledge Product

 2703
 Acquisition Milestone Support

Notes:

- Establish Cooperative Research and Development Agreements with vendors willing to work with the CG Research and Development Center for mutual benefit.
- Coordinate with CG-NAV and CG Director of International Affairs and Foreign Policy to involve International Association of Marine Aids to Navigation and Lighthouse Authorities as partners.

RDC Research Lead: Ms. Irene Gonin CG-926 Domain Lead: Ms. Karin Messenger

For more information, call (860) 271-2600 or e-mail RDC-Info@uscg.mil



Ballast Water Management (BWM) Research and Development

Mission Need: Reduce Nonindigenous Invasive Species (NIS) transport risks by commercial vessels in U.S. waters, including the Great Lakes (GL).

Project Objectives:

- Determine the most practical BWM practices for Laker operators to reduce the risks of transporting NIS from one region of the GL to another when they are introduced from the outside by ocean-going ships.
- Research and develop robust, science-based technical Quality Assurance (QA) protocols to validate sub-Independent Lab (IL) QA/Quality Control shipboard test programs that support BWM System Type Approval (TA).
- Determine the availability and capabilities of existing technologies that field inspectors could use to verify compliance with the Ballast Water Discharge Standard (BWDS).
- Analyze the CG BWM Program impacts on GL invasion rates.

Key Milestone / Deliverable Schedule:

	Project Start (FY17-18 Scope of Work) 1 Oct 17 🗸
	FY17-18/FY18-19 Great Lakes Restoration Initiative Scope
5	Ballast Water Management Alternatives for Lakers (Report) 31 Mar 20 🗸
5	IL Auditing Protocol For Facilities Performing TA Testing of
	BWM Systems (Report)17 Jun 20 🗸
	FY19-20 Great Lakes Restoration Initiative Scope
۲	Current State of BWDS Compliance Technologies (Report) Jan 21
5	Audit Protocols for Shipboard Tests by ILs (Report)Sep 21
5	Technical Guidance for Use, Maintenance, and Training of
	BWDS Compliance Tools (Report) Sep 21
۲	Sampling Plan for Invasion Rates of NIS in the GL (Report) Dec 21
5	Functional Char. for BWDS Compliance Tools (Report) Apr 22
r	Evaluation of Commercially Available BWDS Compliance
	Technologies (Report)
	FY20-21 Great Lakes Restoration Initiative Additional Tasking Sep 23
	Project End (FY17-21 Scope of Work) Sep 23



Sponsor:CG-OES, Great Lakes National Program OfficeStakeholder(s):Marine Safety Center, CG-CVC

Project #:Anticipated Transition:Knowledge Product4135Standards/Regulations

Notes:

- Great Lakes Restoration Initiative funding (DW-070-20000108-0).
- Collaboration with Naval Research Laboratory.
- Collaboration with Smithsonian Environmental Research Center.
- Collaboration with the DOT Maritime Administration and
- Canadian Dept. of Fisheries & Oceans and Transport Canada. **RDC Research Lead:** CG-926 Domain Lead:

RDC Research Lead:	CG-926 Domain Lead:
Ms. Gail Roderick	Ms. Karin Messenger

For more information, call (860) 271-2600 or e-mail RDC-Info@uscg.mil



Evaluation of Potential CG Use of CubeSats

Mission Need: Investigation and assessment of the operational utility of CubeSat technology for U.S. Coast Guard (CG) missions.

Project Objectives:

- Develop and deploy two ground stations for the Mobile CubeSat Command and Control (MC3) ground network, test and document the performance of the MC3 ground stations.
- Participate/partner in CubeSat technology development, test and document CubeSat performance during on-orbit test and evaluation of Polar Scout.
- Perform a CubeSat payload mission assessment that includes CubeSat concept of operations scenarios that would support CG mission needs and influence CubeSat requirements.
- Prepare a CubeSat technology roadmap to support the most pressing CG mission needs, including development, deployment and operations and maintenance planning factors.

Key Milestone / Deliverable Schedule: Partner Collaboration/Integrated Product Team Establishment...25 Oct 16 Performance Test Results of Fairbanks Polar Scout Ground * Station (Report) 20 Aug 18 ✓ \star Deploy MC3 Ground Station (New London, CT)...... 26 Jan 19 ✓ Performance Test Results of New London Polar Scout Ground ★ Station (Report)...... 1 Jul 19 ✓ \star Coast Guard Use of CubeSat Technology Assessment and Roadmap (Report)9 Sep 20 ✓ Project End......9 Sep 20 ✓



Sponsor:CG-SAR
DHS S&T (BIM), CG-25, CG-26, CG-761,
CG-771, CG-MLE, CG-MER3, IIP, D17, CGA

Project #: Anticipated Transition: Product

7759 Fielded Prototype

Notes:

- Partner with U.S. Department of Homeland Security Science & Technology Directorate, U.S. Air Force Space Rapid Capabilities Office, National Oceanic and Atmospheric Administration, Naval Postgraduate School, and CG Academy to launch and evaluate CubeSat technology.
- Collaborate with Air Force Institute of Technology, U.S. Navy Program Executive Office Space Systems, and other agencies.
- Leverage Lawrence Livermore National Laboratory.

RDC Research Lead:	CG-926 Domain Lead:
LCDR Grant Wyman	Ms. Holly Wendelin

For more information, call (860) 271-2600 or e-mail RDC-Info@uscg.mil



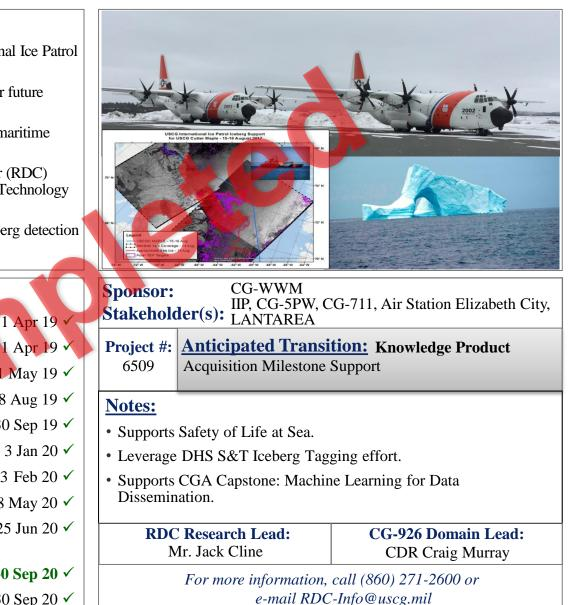
Iceberg Detection and Information Dissemination Methods

Mission Need: Improve quality of iceberg detection using satellite images and improve customer information dissemination.

Project Objectives:

- Research product dissemination methodologies for current International Ice Patrol (IIP) Iceberg Limit product.
- Improve current dissemination and shape requirements/limitations for future products.
- Develop additional products which provide more information to the maritime public regarding navigation risks posed by icebergs.
- Act as the U.S. Coast Guard (CG) Research and Development Center (RDC) liaison to the Department of Homeland Security (DHS) Science and Technology Directorate (S&T) Iceberg Tagging effort.
- Develop understanding of the application of machine learning to iceberg detection in Sentinel 1 satellite images.

Document Current Iceberg Product Development
Evaluate output of DHS S&T Iceberg Tagging Effort
Investigate New Distribution Process 3 Jan 20 ✓
Tracking Data Usage
Investigate Machine Learning
Identify New Products
Iceberg Detection and Information Dissemination Methods
(Report) 30 Sep 20 ✓
Project End



Indicates RDC product.



 \star

Acquisition Directorate Research & Development Center

CG Nearshore Use of FirstNet

Mission Need: Interoperable voice and high speed data communications among Sector Forces and First Responders within Sea Area A1 (within 20 nautical miles of shore).

Project Objectives:

- Leverage a Cooperative Research and Development Agreement (CRADA) to investigate U.S. Coast Guard (CG) operational use of the National Public Safety Broadband Network (commonly called FirstNet).
- Assess the feasibility and effectiveness of leveraging CG infrastructure (e.g., Rescue 21 towers) to enhance FirstNet designs.
- Adapt 4G/LTE technology for the maritime environment to best support the CG, public safety, U.S. Department of Defense, and Other Government Agencies within 20 nautical miles of shore.

Phase 1: Deploy handsets, FirstNet Enhanced Push To Talk (EPTT), blue force tracking, and Geosuite.

Phase 2: Optimize radio access network, FirstNet integrated dispatch console, and EPPT enhanced equipment.

Phase 3: Deploy Band 14 vessel routers.

Key Milestone / Deliverable Schedule:

Project Start1 Mar 18 ✓
Limited User Evaluation Start1 Feb 19 \checkmark
CG FirstNet Maritime Test Range: Phase 11 Feb 19 \checkmark
CG FirstNet Maritime Test Range: Phase 2 19 Aug 19 ✓
Coast Guard Nearshore Use of FirstNet (Brief) 22 Nov 19 ✓
CG FirstNet Maritime Test Range: Phase 3
Sector Key West Full Scale Exercise11 Mar 20 ✓
Limited User Evaluation 31 Mar 20 ✓
Coast Guard Nearshore Use of FirstNet: Test Results and Recommendations (Report) Oct 20
Project End Oct 20



Sponsor: CG-67 CG-255, CG-721/31/41/51/61/91, C4IT SC **Stakeholder(s):** LANT/PAC-6, C3CEN, TISCOM, D7, JIATF **Project #:** Anticipated Transition: Product Fielded Prototype 58041 Notes: • Project includes use of a CRADA. • Partners: FirstNet Program Office. **RDC Research Lead:** CG-926 Domain Lead: Mr. Jon Turban, P.E. Ms. Holly Wendelin For more information, call (860) 271-2600 or

or more information, call (860) 271-2600 o e-mail RDC-Info@uscg.mil

★ Indicates RDC product.



Acquisition Directorate Research & Development Center

UNCLAS/USCG Research & Development Center Internet Release is Authorized

Evaluate Network Accelerator Technology to Improve Cutter Information Technology (IT) Performance

Mission Need: Hardware and software solutions to improve cutter IT performance.

Project Objectives:

- Review background issues and previous/current U.S. Coast Guard (CG) efforts to document and improve cutter IT application performance.
- Evaluate commercially available equipment that could improve network performance in a degraded, or high-latency environment.
- Perform limited user evaluation of selected equipment on an afloat unit.
- Investigate best practices, including transition to the cloud, to improve IT performance in a degraded, disconnected and high latency environment.
- Perform market research for CG database presentation tools to potentially support next generation Enterprise Service Bus (ESB).
- Make recommendations to sponsor and stakeholders about ways to most improve cutter IT application performance.

Key Milestone / Deliverable Schedule:

Project Start
Review of CG Previous/Current Efforts 31 Dec 19 ✓
Evaluate Network Accelerator Technology 28 Feb 20 ✓
Limited User Evaluation of Selected Equipment 28 Aug 20 ✓
Network Accelerator Tech Evaluation (Brief)Nov 20
Investigate Best Practices for SoftwareMar 21
Perform Market Research for Next Generation ESB May 21
Improve Cutter IT Application Performance (Report) Jul 21
Project EndJul 21



 Sponsor:
 CG-68

 Stakeholder(s):
 CG-761, C4IT SC, CG-67, CGCYBER

 Project #:
 Anticipated Transition:

 8702
 Anticipated Transition:

 Notes:
 •

 •
 Obtained approved and signed Cooperative Research and

- Obtained approved and signed Cooperative Research and Development Agreement with SWISGH Data Inc for commercial technology testing aboard USCG Cutters.
- Acquire support with testing aboard the NSC Hamilton (WMSL-418), and the FRC Nathan Bruckenthal (FRC-154).

RDC Research Lead:	CG-926 Domain Lead:
Mr. David Cote	Ms. Holly Wendelin

For more information, call (860) 271-2600 or e-mail RDC-Info@uscg.mil

★ Indicates RDC product.



Research & Development Center

UNCLAS/USCG Research & Development Center Internet Release is Authorized

Automatic Identification System (AIS) Cyber Security

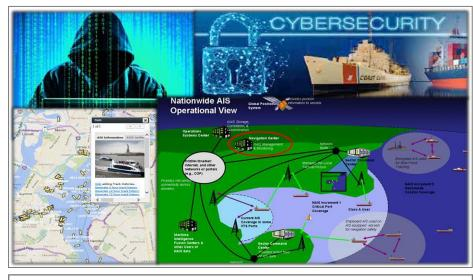
Mission Need: Improve mariner safety by hardening the AIS against cyber attacks.

Project Objectives:

- Investigate existing national and international cryptography research for data message authentication.
- Investigate previous signal bit-level research on extending AIS range to possibly address cybersecurity through signal verification of radio frequency information (AIS 2.0).
- Research Nationwide AIS data machine learning implementations that could augment AIS monitoring and alerting.
- Trial and demonstrate promising efforts.
- Report results and recommendations to support future implementation.

Key Milestone / Deliverable Schedule:

	Project Start	Oct 19 ✓
	Research Encryption Methods Proposed Internationally30	Jun 20 🗸
★	AIS Data Authentication (Brief)	Oct 20
	Lab Demonstration of AIS Cyber Attack Defense & MitigationN	Mar 21
	AIS Machine Learning Applicability	Apr 21
★	AIS Signal Verification (Brief)	Jan 21
★	AIS Machine Learning (Brief)	Jun 21
★	AIS Cyber Security (Report) S	Sep 21
	Project End	Sep 21



Sponsor: CG-761 CG-68, CGCYBER, CG-761, CG-NAV, ICC, **Stakeholder(s):** MIFCLANT/PAC. CGA

Project #: Anticipated Transition: Knowledge Product 8701

Standards/Regulations

Notes:

- Possible partnership with Naval Postgraduate School.
- Leverage RDC Project 2218, Countering GPS Interference, and Project 6211, Next Generation Arctic Navigational Safety Information System.
- Leverage the U.S. Department of Homeland Security Homeland Security Systems Engineering and Development Institute/MITRE for machine learning analysis.

RDC Research Lead: Mr. Jay Spalding

CG-926 Domain Lead: Ms. Holly Wendelin

For more information, call (860) 271-2600 or e-mail RDC-Info@uscg.mil

Indicates RDC product.



Acquisition Directorate Research & Development Center

Radio Frequency (RF) Communications in a Cloud Environment

Mission Need: RF communications capabilities as virtualized services in a cloud environment.

Project Objectives:

- Satisfy existing RF Comms requirements by leveraging CG network infrastructure along with Coast Guard One View (CG1V) and approved Cloud Access Points.
- Investigate the cloud service, architecture, and implementation that provides the best solution for replacing existing RF Comms components in the Rescue 21 (R21) system.
- Replace existing backend server components currently deployed at R21 Remote Fixed Facilities and Sector Command Centers with cloud- based capabilities and perform system demonstration (Phase 1).
- Replace existing R21 user console with cloud-based web accessible interface and perform system demonstration (Phase 2).
- Assess operational improvements and make NextGen R21 recommendations.

Key Milestone / Deliverable Schedule:

Project Start	… 12 Feb 20 ✓
Establish Cooperative Research and Development Agreemer (CRADA)	
Design System Architecture	
Establish Cloud Environment	30 Jun 20 ✓
Deploy and Connect Phase 1 R21 Cloud Prototype	Dec 20
Initiate Phase 1 Testing	Dec 20
RF Comms Cloud Suitability Phase 1 (Brief)	Jan 21
Develop and Deploy Phase 2 User Interface to CG1V	Mar 21
Initiate Phase 2 Testing	Apr 21
RF Comms Cloud Suitability (Report)	Sep 21
Project End	Sep 21



Sponsor: Stakeholo	Sponsor: Stakeholder(s): CG-761 CG-68, CG-67, CG-741, CG-SAR, C5ISC, CGCYBER	
Project #: Anticipated Transition: Product 8503 Fielded Prototype		
Systems Leverag 	 Notes: Technical design and execution with C5ISC Remote Mission Systems Product Line. Leverage CRADA with industry. Coordinate with CG-68 for CG cloud pilot. 	
RDC	C Research Lead:	CG-926 Domain Lead:

Ms. Holly Wendelin For more information, call (860) 271-2600 or e-mail RDC-Info@uscg.mil

Ms. Anita Trombino

★ Indicates RDC product.



★

 \star

Extended Reality (XR) Capabilities for Coast Guard Mission Support

Mission Need: Improve the efficiency and effectiveness of maintenance and training across all U.S. Coast Guard (CG) communities.

Project Objectives:

- Identify maintenance, training, tools, processes, and procedures used by military and industry that will enhance the CG's ability to train personnel and perform maintenance on CG assets with the following goals:
- Reduce the labor burden of technicians by providing current maintenance information via XR technologies.
- Increase the availability of assets by improving the efficiency of maintenance and reducing costly errors.
- Improve the effectiveness of training and reduce the time to train personnel.
- Create a roadmap that will enable sponsor to generate requirements and successfully implement extended reality capabilities throughout the CG to improve the performance of mission support services.

Key Milestone / Deliverable Schedule:

	Project Start
★	Market Research/Technology Assessment (Brief)19 Dec 18 🗸
	87' WPB Augmented Reality Maintenance Prototype Delivered18 Sep 19 \checkmark
	Aviation Augmented Reality Maintenance Prototype Delivered Jan 21
★	Limited User Evaluation - Surface Community (Brief)Apr 21
★	Limited User Evaluation - Aviation Community (Brief)Aug 21
	Marine Inspection XR Training Prototype Delivered Sep 21
\star	Limited User Evaluation - Training Community (Brief)Feb 22
	Mission Support XR Roadmap Mar 22
★	XR Capabilities for CG Mission Support (Report & Brief)Jul 22
	Project End Jul 22



★ Indicates RDC product.



Evaluation and Testing of VHF Data Exchange System (VDES) Impacts on the Automatic Identification System (AIS)

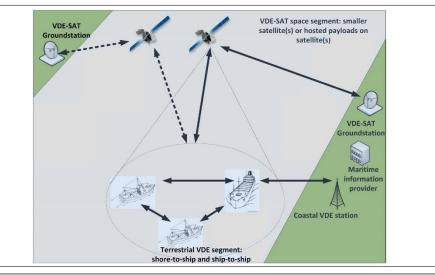
Mission Need: Determine VDES benefits and path to implementation to support U.S. Coast Guard (CG) operations.

Project Objectives:

- Develop a technology roadmap for use of VDES:
- Perform literature review, investigate the maturity of standards, market research of VDES equipment, analyze findings from worldwide VDES field trials, and identify steps for CG implementation.
- Phase 1 VDES limited user evaluation to develop a transition plan to:
 - Shift CG tactical data transmissions from AIS channels to proposed frequencies for application specific message channels.
- Phase 2 VDES limited user evaluation to:
 - Evaluate usage of different VDES channels to support various data types.
 - Investigate operational needs to support shore-side management of VDES.
 - Perform system level testing for frequency interference, limits to system overloads, message reception rates, out-of-bound interference, etc.

Key Milestone / Deliverable Schedule:

	Project Start 1 Oct 19 ✓
	Technology Roadmap Investigation 30 Sep 20 ✓
★	VDES Technology Roadmap (Report) Feb 21
	Test Plan, Equipment Integration, and Bench Test Mar 21
	Phase 1 Field Trials – VDES Limited User Evaluation Oct 21
*	Sensitive but Unclassified Tactical Information Exchange and Display System (STEDS) using VDES (Report) Dec 21
	Phase 2 Field Trials – VDES Limited User Evaluation Oct 22
★	VHF Data Exchange System Field Trial (Report & Brief) Mar 23
	Project EndMar 23



Sponsor:CG-761Stakeholder(s):CG-67, CG-68, CG-9335, CG-NAV, NAVCEN, C5ISC		
Project #: 8703	Anticipated Transition: Knowledge Product Future Technology	
Notes: • Work closely with the Canadian Coast Guard, Electronics and		
• Leverage	tion Services, Quebec. e prior CG Research and Development Center work ed concerning options and impacts for VDE and AIS.	

RDC Research Lead: Ms. Irene Gonin

CG-926 Domain Lead: Ms. Holly Wendelin

For more information, call (860) 271-2600 or e-mail RDC-Info@uscg.mil



Risk Based Cruise Ship Safety Score

Mission Need: Improve cruise ship risk assessments through a risk assessment score based on a vessel's exam results.

Project Objectives:

- Evaluate current practices to determine a cruise ship's risk for a safety or security incident.
- Working with subject matter experts, evaluate deficiencies (risk and/or consequence) and appropriately categorize deficiencies and assign appropriate weights.
- Develop a prototype, an automated method, to determine a cruise ship's risk assessment via its deficiency exam results and corresponding deficiency category weights.
- Receive feedback from industry on the effectiveness of the prototype's outputs.

Key Milestone / Deliverable Schedule:

Project Start	1 Oct 18 ✓
Analysis of Current Practices in Place	
Categorize and Quantify Deficiency Severity.	17 Jul 19 🗸
Develop Weighted Deficiency Scoring System	
Prototype Development and Beta Testing	
Preliminary Testing and Analysis with Users	5 Mar 20 ✓
Prototype and Graphical User Interface for the Cruise National Center of Expertise (Prototype & GUI)	•

Project End......6 Mar 20 ✓



 Sponsor:
 CG-5P-TI

 Stakeholder(s):
 Cruise Ship National Center of Expertise

 Project #:
 Anticipated Transition:

Project #:Anticipated Transition:Product3502Fielded Prototype

Notes:

• Leverages prior U.S. Coast Guard Research and Development Center work related to vessel inspections.

RDC Research Lead: Mr. Sam Cheung CG-926 Domain Lead: CDR James Small

For more information, call (860) 271-2600 or e-mail RDC-Info@uscg.mil

★ Indicates RDC product.

 \star



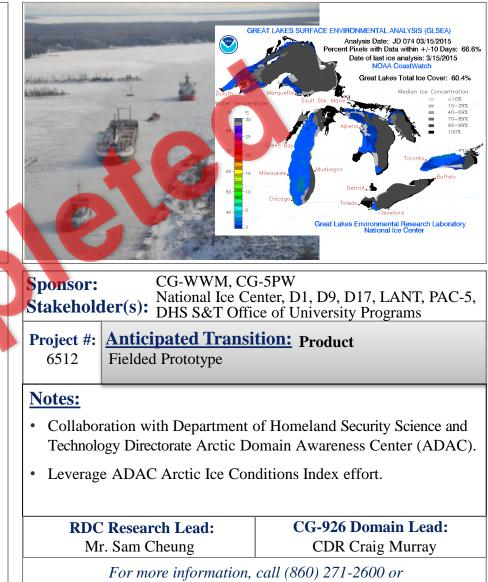
Ice Condition (ICECON) Risk Assessment Tool(s)

Mission Need: Method to forecast and share ice conditions.

Project Objectives:

- Develop ICECON classification methodology.
- Develop ship classifications for Great Lakes.
- Validate ice and ship classifications with observed conditions.
- Develop ICECON nowcast and forecast methodology.
- Adjust forecast methodology with icebreaker activity.
- Provide ICECON forecast system for decision support.
- Conduct a feasibility analysis for the development of an Arctic ICECON.

	Key Milestone / Deliverable Schedule:	
	Project Start	1 Oct 16 🗸
	ICECON Workshop	29 Nov 16 🗸
\star	ICECON Update (Brief)	
★	ICECON Update (Brief)	
★	ICECON Update (Brief)	
	ICECON Model Categorization	
★	Ice Condition (ICECON) Model (Brief)	
	Project End	



or more information, call (860) 271-2600 o e-mail RDC-Info@uscg.mil

★ Indicates RDC product.



Exploring Machine Learning (ML) for Application In USCG Mission Planning & Disaster Response

Mission Need: Improve the U.S. Coast Guard's (CG) emergency preparedness and increase response effectiveness.

Project Objectives:

- Phase I:
 - Literature research and review: application of Artificial Intelligence (AI) and ML to CG Humanitarian Assistance and Disaster Response (HA/DR).
 Assess how the use of AI/ML could enhance the efficiency of CG planning and response process during a crisis.
- Phase II:
 - Naval Postgraduate School conducts ML digital image change detection research.
 - University of Illinois (U of I) conducts ML HA/DR network analysis and natural language processing of the 2010 Haiti earthquake response.

<u>y</u>		
	Sponsor: Stakeholo	CG-OEM der(s): CG-CVC, CG-MER, CG-2, LANT-35, PAC-53
		Anticipated Transition: Knowledge Product Future Technology

Notes:

- Collaboration with the DHS Center University of Illinois (Champaign-Urbana).
- Collaboration with the U.S. Department of Defense Joint Artificial Intelligence Center.

RDC Research Lead: Ms. Christine Hansen CG-926 Domain Lead: CDR Craig Murray

For more information, call (860) 271-2600 or e-mail RDC-Info@uscg.mil

Key Milestone / Deliverable Schedule: Project Start.....

Phase I - Conduct Literature Review and Assess	ment 30 Apr 18 🗸
Initiate Phase II	
Change Detection of Marine Environments Usir	g Machine
Learning (Naval Postgraduate School)	
Thesis A	
Thesis B	24 Jul 20 🗸
U of I Natural Language Processing	31 Jul 20 🗸
Machine Learning for Application in USCG	e
& Disaster Response (Report)	
Project End	

Indicates RDC product.



Research into Navigational Safety Risk Modeling and Analysis Tool

Mission Need: Capability to fully characterize the impact of rerouting traffic, funneling traffic, and placement of offshore structures in terms of risk.

Project Objectives:

- Analytical modeling process and analysis tools to predict changes in traffic patterns and determine the resultant changes in navigational safety risk.
- The ability to assess the proposed wind energy areas to further refine appropriate distances between shipping and structures.
- The ability to assess the need to create routing measures to mitigate risk posed by fixed structures.
- Review Pacific Northwest National Laboratory tool.

	Key Milestone / Deliverable Schedule:		
	Project Start		
	Assessment of Risk Modeling Tools 31 Aug 18 ✓		
	Automatic Identification System Risk Modeling Data Package5 Dec 18 \checkmark		
	Creation of an Offshore Energy Risk Assessment Tool		
	Test Risk Modeling Package		
*	Navigational Safety Risk Modeling and Analysis Tool Summary Report (Model & Report)6 Nov 19 ✓		
	Refine Assessment Tool and Methodology 1 Sep 20 \checkmark		
*	Navigational Safety Risk Modeling and Analysis After Action Report (Report) Dec 20		
	Project EndDec 20		



Sponsor:CG-5PWStakeholder(s):LANT-54, CG-NAV

Project #:Anticipated Transition:Knowledge Product7529Influence Tactics, Techniques, & Procedures

Notes:

• Continuation of the Atlantic Coast Port Access Route Study with requirements as documented in the Interim Report from Jul 2012 and the Final Report from Feb 2016.

RDC Research Lead: Ms. Christine Hansen CG-926 Domain Lead: CDR Craig Murray

For more information, call (860) 271-2600 or e-mail RDC-Info@uscg.mil

★ Indicates RDC product.



Machine Learning Platforms to Improve Coast Guard Tools


Mission Need: Demonstrate the value and application of machine learning for improving USCG tools.

Project Objectives:

- Initial review will provide an understanding of current AI/ML uses in the CG, U.S. Department of Defense (DoD), and U.S. Department of Homeland Security (DHS).
- Project will result in a clear understanding of AI/ML uses to support CG missions.
- Project will identify promising AI/ML technologies for incorporation into CG applications, as well as any infeasible technologies or those that are not yet mature enough to support CG applications.
- Proof of Concept will demonstrate selected use case from CG Ideas at Work campaign and positive impact to CG mission outcomes.

Key Milestone / Deliverable Schedule:

	Project Start 1 Oct 19 ✓
	Identify High-level Application Areas for AI/ML Solutions 30 Jun 20 \checkmark
	Review current DoD, DHS, and USCG applications for AI/ML and Identify Application area for Solution Development28 Sep 20 ✓
	Develop and Document Proof of Concept for Rescue 21
	(selected Application Area) Jan 21
•	Develop Solution for Selected Application Area
	(Prototype) Feb 21
-	Machine Learning Platforms to Improve Coast Guard
	Tools (Report) May 21
	Project EndMay 21



Notes:

- Potential partnerships with other service organizations in R&D.
- Leverage AI/ ML efforts by DoD and DoE labs, MIT Lincoln Laboratory, and Argonne National Laboratory.
- Conduct a literature review of current DoD applications.
 RDC Research Lead:
 Mr. Sam Cheung
 CDR Craig Murray

For more information, call (860) 271-2600 or e-mail RDC-Info@uscg.mil

★ Indicates RDC product.



Acquisition Directorate Research & Development Center

UNCLAS/USCG Research & Development Center Internet Release is Authorized

Condition-Based Maintenance (CBM) for Coast Guard Asset Product Lines

Mission Need: Targeted CBM for higher asset availability and reduced life cycle costs.

Project Objectives:

- Implement condition-based and predictive maintenance activities within the surface and aviation communities by researching and documenting significant opportunities for using leading indicators and readily available system information, including the following system characteristics: interfaces, data structure, data analysis, and data display that support a data driven system.
- Develop demonstration case studies using predictive maintenance with U.S. Coast Guard (CG) data to provide recommendations for systems and steps required to accommodate desired functional characteristics of a data driven system.

Key Milestone / Deliverable Schedule:

Project Start 1 Apr 19 ✓
Surface Asset Maintenance Characteristics Reviewed 1 Apr 19 🗸
Surface CBM Market Research Conducted 29 Oct 19 ✓
Academic Partnership Engagement Completed 1 Dec 19 ✓
CBM for CG Asset Product Lines (Brief) 14 Feb 20 ✓
Aviation Asset Maintenance Characteristics Reviewed 15 Feb 20 🗸
Aviation CBM Market Research CompletedOct 20
CBM for CG Asset Product Lines Summary Report (Report) Sep 21
Project End Sep 21



Sponsor: CG-45, CG-41 Stakeholder(s): SFLC, ALC

Project #:Anticipated Transition:Knowledge Product9204Acquisition Milestone Support

Notes:

- Partner with the CG Surface Forces Logistics Center (SFLC) and Aviation Logistics Center (ALC) to make recommendations.
- Potential partnership with GOTS providers, Naval Postgraduate School, Air Force Institute of Technology, Naval Academy, Massachusetts Institute of Technology, DHS S&T Office of University Programs, and Connecticut National Guard.

RDC Research Lead: Ms. Christine Hansen

CG-926 Domain Lead: CDR Craig Murray

For more information, call (860) 271-2600 or e-mail RDC-Info@uscg.mil

Indicates RDC product.



Maritime Unmanned System Technology (MUST)

Mission Need: Improved U.S. Coast Guard (CG) persistent maritime domain awareness using Autonomous Underwater and Surface Vehicles (AUSV).

Project Objectives:

- Establish CONOPS for USV incorporation into various CG missions.
- Provide an academically rigorous M&S evaluation of the CONOPS.
- CONOPS will inform T&E efforts by USCG & DHS.
- CONOPS will provide basis for initial USV capabilities for other DHS components.

Key Milestone / Deliverable Schedule:

Project Start1 Oct 19 v
Scoping/Baseline and Desired Payload Functional Characteristics30 Sep 20 v
RDC MSA Branch AUSV Sensor Network System
Modeling Contract Dec 20
Technical Development/Integration Planning Jan 21
Test Event 1 – Single AUSV Evaluation May 21
Test Event 2 – Multiple AUSV Evaluation Aug 21
MUST - FY21 Test & Evaluation Progress Update (Brief) Nov 21
Test Event 3 – Swarming AUSV Evaluation Aug 22
MUST - FY22 Test & Evaluation / Viability Progress
Update (Brief) Nov 22
Test Event 4 – Teaming AUSV Evaluation Sep 23
Maritime Unmanned System Technology (Report) Nov 23
Project End Nov 23



 Sponsor:
 DHS S&T, CG-261

 Stakeholder(s):
 CG-721, CG-MLE, LANTAREA/PACAREA

 Project #:
 Anticipated Transition:

 7820
 Future Technology

Notes:

• Partner with the U.S. Department of Homeland Security (DHS) Science and Technology Directorate (S&T) and U.S. Naval Research Laboratory.

RDC Research Lead: Ms. Christine Mahoney CG-926 Domain Lead: Mr. Scott Craig

For more information, call (860) 271-2600 or e-mail RDC-Info@uscg.mil

★ Indicates RDC product.



Define and Communicate Exclusion Zones

Mission Need: Capability to physically mark and clearly communicate the boundaries of an area of exclusion, including both fixed and moving security zones.

Project Objectives:

- Review user needs, consider short-term and longer-term solutions.
- Investigate solutions on the market to determine the best possible solutions to evaluate.
- Select and test prototype solution(s) that will unambiguously mark fixed and moving security zones.



Key Milestone / Deliverable Schedule: Define and Communicate Exclusion Zones (DCEZ): * Sponsor Change to CG-721..... 6 Mar 15 ✓ Manufacturing Delay of Test Articles...... 19 Feb 16 ✓ Demonstration of Capabilities...... 15 Aug 16 √ DCEZ: Short-Term Field Evaluation (Report)13 Jan 17 ✓ \star Conduct Long-Term Solution Field Evaluation 31 Aug 19 ✓

Sponsor: CG-721 Stakeholder(s): CG-MSR, MSRT, AREA-3, CG-MLE

Project #: Anticipated Transition: Product Fielded Prototype 5921

Notes:

• Leverages previous work on Project Unambiguous Warning Devices.

RDC Research Lead: Ms. D.J. Hastings

CG-926 Domain Lead: LT Steve Hager

For more information, call (860) 271-2600 or e-mail RDC-Info@uscg.mil

T Indicates RDC product.



Evaluation of Three-Dimensional (3D) Printing Technology for Coast Guard Applications Mission Need: Assessment of the potential for 3D printers to improve mission readiness by reducing logistical

support lead times.

Project Objectives:

	 Research the advancements made with the spiral development of 3D printing technology with respect to Coast Guard applications. Identify CG units that are best suited to implement additive manufacturing, conduct training, and trial 3D printing technologies. Research cost, logistical, and performance issues that could be addressed with 3D printing and additive manufacturing. Work with Surface Forces Logistics Center and Aviation Logistics Center to develop the required process for approving 3D printed parts for operational use. Document findings and provide recommendations for decision makers. 	
1	Key Milestone / Deliverable Schedule: Project Start	Sponsor: CG-44 CG-11, CG-41, CG-43, CG-45, CG-731, CG-751, CG-DOL, DIUx Project #: Anticipated Transition: Fielded Prototype
*	Applications (Report)	 Notes: Partnering with the Chief of Naval Operations' Rapid Innovation Cell, Naval Warfare Development Command. Partner with Oak Ridge and Lawrence Livermore National Labs.
		RDC Research Lead: Mr. Jason StoryCG-926 Domain Lead: LT Steve HagerFor more information, call (860) 271-2600 or
		e-mail RDC-Info@uscg.mil





Safety Parameters for ICE Operations (SPICE Ops)

Mission Need: Technical data for personnel and equipment performance in extreme cold weather during ice operations.

Project Objectives:

- Establish exposure limits for Search and Rescue (SAR) team members wearing dry suits while exposed in open air.
- Evaluate the impact of extreme cold on the SAR vest and other electronic equipment to determine degradation values based on environmental conditions.
- Provide safe guidelines and identify risk mitigation strategies for personnel conducting operations on the ice.

Key Milestone / Deliverable Schedule:

Project Start	1 Dec 1	17 🗸
Conduct Human Physiological Data Collection at D9 Units	8 Feb 1	8 🗸
Develop and Acquire Electronic Equipment Test Plan	6 Jun 1	18 🗸
Complete Electronic Equipment Testing	21 Sep 1	18 🗸
Develop Personal Protective Equipment (PPE) Test Plan 1	11 Nov 1	18 🗸
Conduct PPE Testing	6 Dec 1	18 🗸
Conduct Human Modeling	15 Mar 1	[9 ✓
Electronic Equipment and Dry Suit Human Modeling (Brief) 2	22 Aug 1	19 √
D9 Ice Rescue Committee Facilitated Discussion	17 Oct 1	19 ✓
Personal Locating Beacon Testing	31 Jan 2	20 🗸
Safe Parameters for Ice Operations (Report)2	29 Apr 2	20 🗸
Project End	29 Apr 2	20 🗸



Sponsor:CG-731Stakeholder(s):CG-SAR, D1, D9, FORCECOM

Project #:Anticipated Transition:Knowledge Product5301Influence Tactics, Techniques, & Procedures

Notes:

- Partnering with U.S. Army Natick Soldier Research, Development & Engineering Center and U.S. Army Corps of Engineers' Cold Regions Research and Engineering Laboratory.
- Cooperative Research and Development Agreement completed for PPE testing.

RDC Research Lead: LT Ryan Huebner CG-926 Domain Lead: LT Steve Hager

For more information, call (860) 271-2600 or e-mail RDC-Info@uscg.mil

Indicates RDC product.



Corrosion Control and Monitoring

Mission Need: Research and mitigate corrosion impacts on cutters by increasing mission support efficiencies and reducing costs.

Project Objectives:

- Identify and benchmark current U.S. Coast Guard (CG) corrosion mitigation strategies.
- Research the recent advancements in commercial anti-corrosion coating technologies with respect to CG surface fleet applications.
- Coordinate with U.S. Navy and other government/military services to gather their corrosion mitigation strategies.
- Stand up a CG Corrosion Integrated Product Team (IPT) to down-select promising corrosion technologies.
- Based on the research, compile a report and provide recommendations in a Corrosion Roadmap.
- Conduct Limited User Evaluations (LUE) of selected technologies.
- Research CG cutter hull blasting and recoating intervals.
- Research remote buoy corrosion monitoring systems.

Key Milestone / Deliverable Schedule:

Project Start
Benchmark CG Corrosion Strategies 15 May 17 ✓
Conduct Market Research1 Jul 17 ✓
Review Request for Information Results 15 Oct 17 ✓
Review Research Results and IPT Efforts
Corrosion Control Roadmap (Report)
CGC MOHAWK Fluidized Bed Coated Watertight Doors Installed
One Component (1K) Polysiloxane Navy Eval Review30 Jul 20 ✓
Limited User Evaluations17 Sep $20 \checkmark$
Corrosion Coating Evaluation (Report)17 Sep 20 \checkmark
Project End17 Sep 20 ✓



Sponsor: CG-45 Stakeholder(s): SFLC, CG-41, CG-43, CG-44, CG-751, AREA-3

Project #: Anticipated Transition: Knowledge Product Influence Tactics, Techniques, & Procedures 7760

Notes:

- Partnerships with the Office of Naval Research and CG Surface Forces Logistics Center (SFLC).
- Test articles scheduled for incorporation onboard 210' and 270' Medium Endurance Cutters.
- Includes Fluidized Bed Coating and One Component (1K) Polysiloxane treatments.

RDC Research Lead:	CG-926 Domain Lead:
Mr. Mike Coleman	LT Steve Hager

For more information, call (860) 271-2600 or e-mail RDC-Info@uscg.mil

Indicates RDC product.



Arctic Technology Evaluation 2019-2020


Mission Need: Provide support to relevant research efforts in the Arctic.

Project Objectives:

- Support projects which develop capability improvements in the execution of U.S. Coast Guard (CG) missions in the Arctic.
- Nurture joint efforts and interagency cooperation between government sectors and civilian entities on the North Slope and abroad.
- Facilitate and support other Arctic projects, including Department of Homeland Security Science and Technology Directorate initiatives.
- Monitor technology progression.

Key Milestone / Deliverable Schedule:

Project Start
Identify Partners/Technologies/Test Plans (FY19) 14 Jun 19 ✓
Solicit FY20 Research Efforts/Partners 30 Aug 19 ✓
Conduct Tests/Demonstrations on USCGC HEALY (FY19) 28 Oct 19 ✓
Arctic Technology Evaluation 2019 – Communications Technology Focus (Application Note)
Identify Partners/Technologies/Test Plans (FY20)28 Jul 20 🗸
Complete Tests/Demonstrations on USCGC CAMPBELL (FY20) Oct 20
Arctic Technology Evaluation FY20 (Application Note)Dec 20
Project EndDec 20



Sponsor:CG-751Stakeholder(s):D17, PAC-5, LANT-5

Project #:Anticipated Transition:Knowledge Product62102Future Technology

Notes:

• Outreach partners include the Bureau of Safety and Environmental Enforcement, the Arctic Domain Awareness Center, Department of Defense Labs, U.S. Northern Command, and National Labs.

RDC Research Lead: Mr. Scot Tripp CG-926 Domain Lead: Ms. Holly Wendelin

For more information, call (860) 271-2600 or e-mail RDC-Info@uscg.mil

★ Indicates RDC product.



Low-Cost MDA Pilot

Mission Need: Improve Maritime Domain Awareness (MDA) in remote areas.

Project Objectives:

- Conduct a pilot study/assessment to determine the efficacy of using lowcost commercially available unmanned surface systems, in combination with or on existing fleet platforms, to enhance maritime domain awareness.
- Test technology solutions used by small, remote Pacific Island states and other technologies with little or no logistics funding.
- Utilize industry engagement and technology demonstrations, focus on contractor owned and operated technology.

Key Milestone / Deliverable Schedule:

Project Start
Issue Request for Information for Industry Engagement
Issue Request for Proposal for Industry Owned and Operated Solutions
Award Contract(s)
Low-Cost Maritime Domain Awareness Pilot Study Status Brief27 Aug 20 ✓
Field Demonstration Complete Nov 20
Low-Cost Maritime Domain Awareness Pilot Study (Report) Apr 21
Project End Apr 21



Sponsor: Stakeholo	ler(s): CG-711, CG-72 LANTAREA, I	21, CG-761, CG-MLE, D14, PACAREA, D17
Project #: 7210	Anticipated Transi Future Technology	tion: Knowledge Product
U	ve requirement. the U.S. Coast Guard (C	G) Auxiliary if applicable.

For more information, call (860) 271-2600 or e-mail RDC-Info@uscg.mil

★ Indicates RDC product.

*



UNCLAS/USCG Research & Development Center Internet Release is Authorized

Bromine-Free Water Purification System

Mission Need: Evaluate newer, less hazardous water purification systems.

Project Objectives:

- Prepare to install and operate a Bromine-Free Water Purification System (BF-WPS) onboard a U.S. Coast Guard (CG) National Security Cutter based on system advances made by the U.S. Navy.
- Explore potential issues/aspects of transitioning use of BF-WPS to new CG cutters:
 - Identify feasibility of incorporating BF-WPS on various cutter classes.
 - Estimate ownership costs to include procurement, installation/retrofit, operation, and maintenance.
 - Identify potential benefits of utilizing BF-WPS on CG cutters.



	Key Milestone / Deliverable Schedule:	
	Project Start	
	BF-WPS Purchase and Begin Pilot Study 19 Jun 20 ✓	
★	Bromine-Free Water Purification System (Brief)9 Jul 20 ✓	
	Conclude BF-WPS Pilot Feasibility Analysis Apr 21	
*	Bromine-Free Water Purification System Pilot Study (Report) Jul 21	
	Project End Jul 21	

 Sponsor:
 Surface Force Logistics Center (SFLC)

 Stakeholder(s):
 CG-45, SFLC-LRE

 Project #:
 Anticipated Transition:
 Knowledge Product

 5507
 Future Technology
 Future Technology

 Notes:
 •
 Legislative requirement.

 RDC Research Lead:
 CG-926 Domain Lead:

 Ms. D. J. Hastings
 LT Steve Hager

For more information, call (860) 271-2600 or e-mail RDC-Info@uscg.mil

★ Indicates RDC product.



UNCLAS/USCG Research & Development Center Internet Release is Authorized

Counter Unmanned Underwater Vehicle (C-UUV)/Anti-Swimmer Technology

Mission Need: Improved detection, tracking, classification, and deterrence of underwater threats.

Project Objectives:

• Deliver decision support information regarding improved C-UUV/Anti-Swimmer capabilities for detection, tracking, classification, and deterring underwater threats by performing and documenting results of Limited User Evaluation (LUE) for C-UUV/Anti-Swimmer capabilities.

Key Milestone / Deliverable Schedule:

Please e-mail <u>RDC-Info@uscg.mil</u> for information concerning the Milestones and Deliverable Schedule.



e-mail RDC-Info@uscg.mil





Drug and Explosives Detection Technologies

Mission Need: Improved efficiency in multiple agent detection with accuracy and reliability required to support legal prosecution.

Project Objectives:

- Provide more effective and efficient drug and explosive detection capability options for use by U.S. Coast Guard (CG) members during maritime and shore-based missions.
- Provide support to plan, execute, and report results from Handheld Illicit Drug – Explosive Trace Detector (HID-ETD) Limited User Evaluation (LUE) as part of the U.S. Department of Homeland Security's (DHS) Science and Technology Directorate (S&T) Strategic Sourcing Initiative.

Key Milestone / Deliverable Schedule:

Project Start 1	Oct 19 ✓
HIT-ETD Technical Evaluation CG Feedback Submitted21	Apr 20 ✓
Begin DHS System Assessment and Validation for Emergency Responders (SAVER) Program	Jun 20 ✓
Drug and Explosives Detection SAVER (Report)	Nov 20
HID-ETD LUE Plan Developed and Devices Obtained	Feb 21
Distribute Devices and Begin HID-ETD LUE	Mar 21
Complete HIT-ETD LUE and Retrieve Devices	Aug 21
Handheld Illicit Drug – Explosives Trace Detector (Report)	Sep 21
Project End	Sep 21



Sponsor:CG-721Stakeholder(s):DSF, NSF, CG-MLE, DHS S&T, CG-1B3, FORCECOM				
Project #: Anticipated Transition: Knowledge Product 5807 Influence Tactics, Techniques, & Procedures				
Secret Se Technolo Federal E Administ Leverage	rvice, Federal Protective gy Laboratory, Transpo Emergency Management ration, and U.S. Custom	as of Mass Destruction Office, U.S. e Services, National Urban Security rtation Security Laboratory, Agency, Transportation Security s and Border Protection. 2, Maritime Trace Narcotic		
RDC Research Lead: Ms. D.J. Hastings CG-926 Domain Lead: LT Steve Hager				
	For more information,	call (860) 271-2600 or		

For more information, call (860) 271-2600 or e-mail RDC-Info@uscg.mil

★ Indicates RDC product.



★

Operational Test Agent (OTA) for the sUAS for NSC Program

Mission Need: Independent and objective evaluation of Small Unmanned Aerial Systems (sUAS) operational suitability and effectiveness.

Project Objectives:

- Generate sUAS test plan for the National Security Cutter (NSC) Program.
- Perform Operational Testing & Evaluation (OT&E) of sUAS.
- Provide OT&E report to the sponsor program office.

am.						
18 ✓	Sponsor: Stakeholo	CG-931 der(s): CG-711				
19 ✓ 19 ✓	Project #: 7702	Anticipated Transi Acquisition Milestone	tion: Knowledge Product Support			
19 ✓ 20 ✓ 20 ✓	Notes: • Direct st	upport to Procurement, C	Construction, and Improvement.			
	RDC Research Lead: LTJG Ryan MajorCG-926 Domain Lead Mr. Scott Craig					
		For more information, e-mail RDC	call (860) 271-2600 or -Info@uscg.mil			

Key Milestone / Deliverable Schedule: Project Start. .27 Jun 18 ✓ Develop Test Plan. .2 Apr 19 ✓ Conduct OT&E. .19 Nov 19 ✓ Summary Report of OT&E .16 Dec 19 ✓ OTA for the sUAS for NSC Program (Report) .11 Feb 20 ✓ Project End. .11 Feb 20 ✓

★ Indicates RDC product.



UNCLAS/USCG Research & Development Center Internet Release is Authorized

Diesel Outboard Development

Mission Need: Single fueled fleet.

Project Objectives:

- Research current developmental stage of diesel outboards applicable to U.S. Coast Guard (CG) usage.
- Conduct cost-benefit analysis of implementing diesel outboard engines in the CG.
- Investigate partnership options with manufacturers and other government agencies and test promising diesel outboard engine technologies to better understand performance capabilities.
- Provide recommendations for potential future acquisition initiatives, as appropriate.

	Key Milestone / Deliverable Schedule: Project Start	Spo Sta
	Issue Request for Information	Pro
\star	Diesel Outboard Engine Market Survey Results (Brief) 8 Sep 14 ✓	4
★	Diesel Outboard Engine Cost-Benefit Analysis (Report) 24 Jul 15 ✓	No
	Key Decision Point: Determine Path Forward	• P
	Conduct Spark-Ignited Diesel Outboard Engine Testing31 May 17 ✓	• E
	Conduct Compression-Ignited Diesel Outboard Engine Testing16 Nov 18 ✓	• C
	Key Decision Point: Cancel High Compression-Ignition Engine Testing 11 Jun 19 ✓	
★	Diesel Outboard Engine Test and Evaluation (Report) 22 Apr 20 ✓	
	Project End	



Sponsor: CG-731 Stakeholder(s): CG-46, CG-451

Project #:
4110Anticipated Transition:
Acquisition Milestone Support

Notes:

- Project includes Cooperative Research and Development Agreements.
- Establish partnerships with Joint Task Force-East, U.S. Customs and Border Protection, U.S. Immigration and Customs Enforcement, and U.S. Department of Homeland Security Science and Technology Directorate.
- Continue to leverage partnerships with the U.S. Navy Combatant Craft Division to test diesel outboard engines.

RDC Research Lead:	
Mr. Jason Story	

CG-926 Domain Lead: LT Steve Hager

For more information, call (860) 271-2600 or e-mail RDC-Info@uscg.mil

★ Indicates RDC product.



Support of Alternatives Analysis for the Waterways Commerce Cutter

Mission Need: Support replacing the outdated fleet of inland cutters.

Project Objectives:

- Support Sponsor's Integrated Project Team tasked to:
- Identify replacement options for the inland fleet.
- Review new design options for replacement hulls.
- Review the cost and consequences of buying, leasing, or contracting other boats to perform similar missions.
- Support drafting the Alternatives Analysis Study Plan (AASP) for the Waterways Commerce Cutter.
- Support execution of the AASP by the Naval Sea Systems Command (NAVSEA).

Key Milestone / Deliverable Schedule:

	Project Start	l Jun 17 🗸
*	Waterways Commerce Cutter Alternatives Analysis Study Plan (AASP)	Oct 18 ✓
	AASP Liaison Support to NAVSEA	
*	Support of Alternatives Analysis for the Waterways Commerce Cutter (Closeout Memo)	Apr 20 ✓
	Project End. 29	-



Sponsor: CG-932 Stakeholder(s): CG-751, LANT-5, D8

Project #: Anticipated Transition: Knowledge Product Acquisition Milestone Support 6812

Notes:

- Direct support to Procurement, Construction, and Improvement.
- Leverage all previous approved and signed Acquisition documents.

RDC Research Lead: LTJG Ryan Major

CG-926 Domain Lead: LT Steve Hager

For more information, call (860) 271-2600 or e-mail RDC-Info@uscg.mil



Indicates RDC product.

FY20 Science & Technology Innovation Center (CG-STIC) Tasks

Purpose: To establish a collaborative relationship between the U.S. Coast Guard Innovation Center and the Department of Homeland Security Science and Technology Directorate to share and advance technologies that will be mutually beneficial to both parties.

Title	Objective	Office Supported	Funding Type	RDC POC	CG-926 Domain Lead	Due/ Delivery Date	
Human Language Technology (HLT)	<i>Examine HLT and investigate previously unknown or untried techniques for operational use.</i>	CG-2 CG-721 CG-731	DHS S&T	LCDR Anderson Ogg	CDR James Small	31 Dec 19	~
Transducer Puller for Bay Class	Examine a transducer puller to aid in the removal of hull-mounted transducers in a way that makes the process more efficient, reduces risk to the personnel removing the transducer, and reduces risk of damaging the hull seal making for safer and more efficient replacement.	CG-45 SFLC	DHS S&T	LTJG Ryan Major	CDR James Small	27 Jan 20	~
K9 Equipment Limited User Evaluation	<i>Examine life-saving solutions for K9 companions to include K9 helmets with integrated hearing and eye protection and multi-purpose ballistic and hoist vests.</i>	CG-5R	DHS S&T	LTJG Ryan Major	Ms. Minh-Thu Phan	15 Jun 20	~
Handheld X-ray Backscatter Technology	Examine handheld X-ray backscatter technology and investigate previously unknown or untried techniques for operational use.	CG-2 CG-721 CG-731	DHS S&T	LTJG Ryan Major	Ms. Minh-Thu Phan	16 Jun 20	~
Hydrocarbon Detection Test Strips	<i>Evaluate hydrocarbon test strips for operational use to help quantify and identify oil spill sources and types.</i>	CG-MER	DHS S&T	LCDR Anderson Ogg	Ms. Minh-Thu Phan	28 Jul 20	~
Maritime Object Tracking Technology (MOTT) 1.75	Finalize design as needed from drop testing, obtain ACCB clearance, and test/evaluate for operational use.	CG-711 CG-721 CG-731	DHS S&T	LCDR Anderson Ogg	Ms. Minh-Thu Phan	4 Aug 20	~
	For more information, call (860) 271-2600 or e-ma	uil <u>RDC-Info@</u>	uscg.mil.]



UNCLAS/USCG Research & Development Center Internet Release is Authorized

FY20 Short Term Analytical Support Efforts

Purpose: Provide short term analytical support to CG decision makers with a means to access quick, inexpensive analyses to investigate a wide range of technology issues relating to current or planned CG operations or procurements. Larger analytical support projects will typically require funding to cover the cost of RDC labor & overhead and other direct costs.

Branch	Title	Objective	Office Supported	RDC POC	CG-926 Domain Lead	Due/ Delivery Date	
Aviation	REACT Report: ESS Geo-Position Accuracy	The report will present conclusions concerning ESS geo-positioning accuracy as a function of calibration and maintenance actions performed and recommended re-calibration requirements.	ALC ESD RW Air Stations CG-41 CG-711	Mr. Sean Lester	Mr. Scott Craig	13 Feb 20	~
Aviation	REACT Report: Rotary-wing Trail Lines	A short, summary report of previous analysis completed by RDC on the use of gloves and trail lines during hoisting evolutions.	CG-711	Mr. Sean Lester	Mr. Scott Craig	2 Jun 20	~
MSA	Technology Readiness Assessment for the Waterways Commerce Cutter Acquisition Program	This report serves as supporting documentation for the WCC Technical Assessment and provides the Program Management Office with an independent risk assessment of the technology elements expected in the WCC acquisition.	CG-9327	LT David Kent	CDR Craig Murray	1 Sep 20	~
C5I	REACT Report: LED Test Results	The test results report of radiated emission from LED assemblies will be used to determine updates to regulations for placement of lighting fixtures on vessels, and guidance for manufactures of the assemblies.	CG-672	Mr. Ross Vassallo	Ms. Holly Wendelin	Rescheduled to Dec 20	
		assemblies. For more information, call (860) 271-2600 or e-mail <u>R</u>	DC-Info@uscg.mil.				-

